Public Document Pack



AGENDA

POLICY AND RESOURCES COMMITTEE MEETING

Date: Wednesday, 28 September 2022

Time: 7.00 pm

Venue: Council Chamber, Swale House, East Street, Sittingbourne, ME10 3HT*

Membership:

Councillors Mike Baldock (Chair), Monique Bonney (Vice-Chair), Lloyd Bowen, Derek Carnell, Mike Dendor, Tim Gibson, Mike Henderson, Alan Horton, Julian Saunders, David Simmons, Bill Tatton, Roger Truelove, Tim Valentine, Mike Whiting and Corrie Woodford.

Quorum = 5.

Pages

Information about this meeting

*Members of the press and public can listen to this meeting live. Details of how to join the meeting will be added to the website on Monday 26 September 2022.

Recording and Privacy Notice

Swale Borough Council is committed to protecting the security of your personal information. As data controller we process data in accordance with the Data Protection Act 2018 and the UK General Data Protection Regulation.

This meeting may be recorded. The recording will be retained in accordance with the Council's data retention policy and may be published on the Council's website. By entering the chamber and by speaking at a meeting, whether in person or online, you are consenting to being recorded and to the recording being published.

When joining a meeting online, your username will be visible to others in attendance. In joining the meeting you are consenting to us processing your username. You may use a pseudonym as your username but the use of an inappropriate name may lead to removal from the meeting.

If you have any questions about how we look after your personal information or your rights under the legislation, please email dataprotectionofficer@swale.gov.uk.

1. Emergency Evacuation Procedure

Visitors and members of the public who are unfamiliar with the building and procedures are advised that:

- (a) The fire alarm is a continuous loud ringing. In the event that a fire drill is planned during the meeting, the Chair will advise of this.
- (b) Exit routes from the chamber are located on each side of the room, one directly to a fire escape, the other to the stairs opposite the lifts.
- (c) In the event of the alarm sounding, leave the building via the nearest safe exit and gather at the assembly point on the far side of the car park. Do not leave the assembly point or re-enter the building until advised to do so. Do not use the lifts.
- (d) Anyone unable to use the stairs should make themselves known during this agenda item.

2. Apologies for Absence

3. Declarations of Interest

Councillors should not act or take decisions in order to gain financial or other material benefits for themselves, their families or friends.

The Chair will ask Members if they have any disclosable pecuniary interests (DPIs) or disclosable non-pecuniary interests (DNPIs) to declare in respect of items on the agenda. Members with a DPI in an item must leave the room for that item and may not participate in the debate or vote.

Aside from disclosable interests, where a fair-minded and informed observer would think there was a real possibility that a Member might be biased or predetermined on an item, the Member should declare this and leave the room while that item is considered.

Members who are in any doubt about interests, bias or predetermination should contact the monitoring officer for advice prior to the meeting.

Minutes

To approve the Minutes of the meeting held on 13 July 2022 (Minute Nos. 188 – 200) as correct records.

Part A reports for Recommendation to Council

5.	Miscellaneous constitution updates	5 - 10
6.	Sittingbourne Town Centre - Supplementary Planning Document	11 - 108
Part	B Reports for Decision by the Policy and Resources Committee	
7.	Forward Decisions Plan	109 -
8.	Financial Management Report - First Quarter Monitoring 2022/23	110 111 - 120
9.	Risk Management update	121 -
		136

Issued on Tuesday, 20 September 2022

The reports included in Part I of this agenda can be made available in **alternative formats**. For further information about this service, or to arrange for special facilities to be provided at the meeting, **please contact DEMOCRATIC SERVICES on 01795 417330**. To find out more about the work of the Committee, please visit www.swale.gov.uk

Chief Executive, Swale Borough Council, Swale House, East Street, Sittingbourne, Kent, ME10 3HT



Policy and Resources Committee				
Meeting Date	28 September 2022			
Report Title	Miscellaneous constitution updates			
EMT Lead	David Clifford			
Head of Service	Head of Policy, Governance and Customer Services – Monitoring Officer			
Lead Officer	3			
Classification	Open			
Recommendations	Policy and Resources committee is recommended to propose the following constitutional changes to full council:			
	1. Changes to the Environment committee areas of responsibility (paragraphs 3.1-3.3 of the report).			
	2. An update to the Audit committee areas of responsibility (paragraphs 3.4-3.6 of the report).			
	3. Changes to the table at section 3.6.7.4 of the contract standing orders (paragraphs 3.7-3.9 of the report).			
	4. An addition to the list of areas to which the contract standing orders do not apply (section 3.6.2.3 of the constitution) (paragraph 3.10 of the report).			
	5. Changes to the preamble to the scheme of officer delegations (sections 2.8.1.13 and 2.8.1.15 of the constitution) (paragraphs 3.11-3.14 of the report).			
	6. A further change to the preamble to the scheme of officer delegations (section 2.8.1.5 of the constitution) (paragraphs 3.15-3.16 of the report).			
	7. A new delegation to the director of resources (paragraph 3.17 of the report).			

1 Purpose of Report and Executive Summary

1.1 This report explains the background to a number of fairly minor amendments to the constitution, and invites the Policy and Resources committee to propose these to full council.

2 Background

2.1 Council voted unanimously in October last year to move to a committee system of governance from the 2022/23 municipal year. At the same meeting, council requested the cross-party working group which had been established to consider this governance change to continue its work in overseeing the detail of the new

- constitution. The working group comprises Cllrs Baldock (chair), Bonney, Darby, Henderson, Ingleton, Simmons, Truelove and Valentine.
- 2.2 Since the adoption of the new constitution in April and its coming into effect in May, the working group has continued to meet, with a view both to monitoring the working of the new constitution in practice and recommending improvements where necessary, and to working through the 'issues log' of areas of the old constitution which the group agreed could benefit from review but which were not essential to implementing the move to the committee system.
- 2.3 It is important that the whole constitution is kept under ongoing review, both as a means of ensuring that it is as clear and unambiguous as it can be and of enabling changes suggested by members or officers aimed at improving the efficiency and effectiveness of decision-making to be considered and, where appropriate, implemented. The working group provides a helpful forum for debating such proposals, several of which were discussed at its meeting in early September. These are set out in the 'proposals' section below.

3 Proposals

Environment committee areas of responsibility

- 3.1 Section 2.3.3 of the constitution currently sets out the areas of responsibility of the Environment committee as follows:
 - Refuse collection and recycling;
 - Street cleansing;
 - Climate and ecological emergency;
 - Environmental response, including fly-tipping, contaminated land, animal welfare, pollution control, littering and illegal encampments;
 - Environmental health, including management of public health and safety risks;
 - Air quality;
 - Green spaces, open spaces and grounds maintenance;
 - Flooding, sea defences and coastal protection;
 - Active travel; and
 - Public conveniences.
- 3.2 The chair of the Environment committee has highlighted that some of these bullet points include matters which span the responsibilities of multiple heads of service, and has requested that these are consolidated into the following list, which covers exactly the same matters but grouped into a more logical order:
 - Refuse collection and recycling;
 - Street cleansing;

- Climate and ecological emergency;
- Air quality;
- Active travel;
- Environmental response, including fly-tipping, animal welfare, littering and illegal encampments;
- Environmental health, including management of public health and safety risks, contaminated land, and pollution control;
- Green spaces, open spaces and grounds maintenance;
- Flooding, sea defences and coastal protection; and
- Public conveniences.
- 3.3 Policy and Resources committee is now **recommended** to propose this change to full council.

Audit committee areas of responsibility

- 3.4 Section 2.4.1.3 (ii) of the constitution currently states that the Audit committee should "consider reports dealing with the management and performance of Internal Audit Services, including consideration and endorsement of the 3 year Strategic Internal Audit Plan".
- 3.5 The interim head of Mid-Kent audit has advised that audit planning is no longer by means of three-year strategic plans, and has requested that this wording be amended to the more generic "...including consideration and endorsement of internal audit plans".
- 3.6 Policy and Resources committee is now *recommended* to propose this change to full council.

Contract standing orders

- 3.7 The table at section 3.6.7.4 of the constitution sets out the financial thresholds and procurement procedures. A number of rows in this table covering smaller amounts of spend for which committee approval is not required state that decisions should be 'in agreement with' or 'agreed by' the relevant committee chair.
- 3.8 In the absence of individual member decision-making in the committee system, the formula used elsewhere is for decisions to be 'in consultation with' the committee chair. This does clarify that any formal decision is by the officer, and is arguably a less ambiguous formulation than using the word 'agreed'.
- 3.9 Policy and Resources committee is now **recommended** to propose to full council that wording based on 'agreed' or 'agreement' should be changed to 'in consultation with' in all four of the relevant rows in this table.

3.10 A further change which has been requested by the commissioning manager is to add a point to section 3.6.2.3, which sets out areas to which the contract standing orders do not apply. This would be added as rule 3.6.2.3.8, covering 'Agency staff where the current contract or framework agreements are not suitable due to the specialist nature of roles and/or higher pricing'. Policy and Resources committee is **recommended** to propose this change to full council.

Scheme of officer delegations

- 3.11 The preamble to the scheme of officer delegations currently includes the following text:
 - 2.8.1.13 The delegated powers held by an officer may be exercised by the line manager of that officer, and any Director or Head of Service may authorise other responsible officers (who have the relevant skills and knowledge) to act on their behalf, provided that there is a written record of such authorisation. A central record will be kept.
 - 2.8.1.14 Where the Council, a Committee or Sub-Committee has delegated a function to an officer, the person or body making the delegation may at any time resume responsibility for the function either in respect of a particular matter or generally, and so may exercise the function despite the delegation.
 - 2.8.1.15 In determining the suitability of an officer to be given this authority, regard must be had to the nature of the authority being given, the seniority of the post, the experience of the relevant officer and all other relevant circumstances so as to ensure that the authority and the relevant officer are appropriately matched. This authorisation must:
 - Be in writing, dated and signed by the officer giving the authority;
 - Specifically identify the post and person authorised to carry out the functions;
 - Specifically identify the functions to which the authorisation relates (attach an extract from the scheme as the numbering may change over time); and
 - Identify any conditions (if any) to which the authorisation is subject.
- 3.12 It is strange that section 2.8.1.14 appears where it does, in between two paragraphs which appear to say similar things in different words. It may be that one of these two paragraphs was adopted at some point in the past as a replacement for the other, but that the other was not deleted.
- 3.13 The council does maintain a system for keeping records of what are now known as 'onward delegations' from officers who have a direct delegation down to more junior officers. Section 2.8.1.13 probably covers this point in sufficient detail, but there are potentially some safeguards in 2.8.1.15 which it would be sensible to retain.

- 3.14 With this in mind, Policy and Resources committee is *recommended* to propose to council that section 2.8.1.15 is deleted and section 2.8.1.13 amended to read as follows:
 - 2.8.1.13 The delegated powers held by an officer may be exercised by the line manager of that officer. Any officer with a delegation in this scheme of delegations may authorise other responsible officers who have the relevant skills and knowledge to act on their behalf. A written record of such onward delegations will be kept, identifying the post to whom the delegation is given, the precise delegation(s) involved, and any conditions to which the onward delegation is subject.
- 3.15 Section 2.8.1.5 of the preamble to the scheme of officer delegation currently reads as follows:
 - Any post referred to below shall be deemed to include any successor post or a post which includes within the job description elements relevant to any particular delegation, which were also present in the earlier post and shall include anyone acting up or seconded.
- 3.16 Simply for the avoidance of doubt, and based on a similar provision in the Maidstone constitution, Mid-Kent legal officers have suggested that this should be expanded slightly to read "...in the earlier post and shall include anyone acting up, seconded, or employed on an interim basis". Policy and Resources committee is now **recommended** to propose this change to full council.
- 3.17 Finally, in the interests of efficient and effective decision-making, the director of resources has requested a new delegation as delegation 2.8.7.26, "To determine the most appropriate source of funding for the capital programme each year in order to minimise borrowing costs". Policy and Resources committee is now **recommended** to propose this change to full council.

4 Alternative Options Considered and Rejected

4.1 The recommendations in this report are aimed primarily at 'tidying up' the constitution rather than making radical changes. Nonetheless, some of the proposals would have a substantive impact. The view of officers and of the constitution working group is that these impacts will be positive in terms of the efficiency and effectiveness of council decision-making, but Policy and Resources committee could legitimately decline to propose any or all of them to full council.

5 Consultation Undertaken or Proposed

5.1 A draft version of this report was discussed in detail by the constitution working group at its meeting in early September, and the proposals in this final version reflect the outcome of those discussions.

6 Implications

Issue	Implications
Corporate Plan	Ensuring that the constitution is as clearly written and logically structured as possible, and that its provisions enable efficient and effective decision-making, is essential to the council achieving all of its strategic corporate objectives. The recommendations in this report particularly support the fourth corporate plan priority of 'Renewing local democracy and making the council fit for the future'.
Financial, Resource and Property	Amendments to the delegations to the director of resources, aimed at improving the efficiency and effectiveness of decision-making, are proposed in the body of the report.
Legal, Statutory and Procurement Amendments to the contract standing orders, aimed at improve the efficiency and effectiveness of decision-making, are proving the body of the report.	
Crime and Disorder No implications identified at this stage.	
Environment and Climate/Ecological Emergency	No implications identified at this stage.
Health and Wellbeing	No implications identified at this stage.
Safeguarding of Children, Young People and Vulnerable Adults	No implications identified at this stage.
Risk Management and Health and Safety	No implications identified at this stage.
Equality and Diversity	No implications identified at this stage.
Privacy and Data Protection	No implications identified at this stage.

7 Appendices

7.1 There are no appendices.

8 Background Papers

8.1 There are no background papers.

Policy and Resources Committee Meeting				
Meeting Date	Wednesday, 28 September 2022 7.00 pm			
Report Title	Sittingbourne Town Centre, Supplementary Planning Document, Statement of Consultation Report, June 2022. Sittingbourne Town Centre, Final Supplementary Planning Document, July 2022.			
EMT Lead	Emma Wiggins, Director of Regeneration and Neighbourhoods			
Head of Service	Flo Churchill, Interim Head of Planning			
Lead Officer	Alison Peters, Principal Urban Design and Landscape Officer			
Classification	Open			
Recommendations	Approve the revisions to the SPD due to feedback from the consultation. Brances adaption to Full Council.			
	Propose adoption to Full Council.			

1 Purpose of Report and Executive Summary

- 1.1 With a view to scope the approaches for the future of Sittingbourne town centre in 2020 the Council held a workshop for Councillors. The findings formed the basis of a long-term strategic vision for Sittingbourne that meets the needs and aspirations of a broad range of users and stakeholders to achieve the ambition to shape a place where people want to live, work and spend their leisure time within an active high street.
- 1.2 The Supplementary Planning Document (SPD) was developed over 2021 and summarises the drivers for change as the follows:
 - Residential more residents in and around the Town Centre,
 - Creative, cultural, social historic environment, more culture, arts, creativity, health and education,
 - Employment employment creation and retention, and
 - Events and activities events, activities, family use, temporary pop-ups.
- 1.3 The aim was for a highly graphic explanatory document that should excite the community, provide guidance and certainty for the stakeholders such as landowners and set a steer with regards planning and design policy for the Council's Development Management role.

2 Background

2.1 It is known that our town centres are changing - the way in which we shop, move, socialise and interact has changed and will continue to change even more in the wake of Covid-19. Town centres therefore need to adapt and reposition themselves in order that they continue to thrive and meet the needs of their local communities. Sittingbourne town centre requires refurbishment, regeneration and public realm investment. Like many smaller towns it has struggled in the recessionary period, suffering declining sales, footfall and closures. The Supplementary Planning Document (SPD) is a proactive plan to transform the place, looking not only to future retail and development, but to other uses and activities, that may draw people, enhance prosperity and improve the look, role and general feel of the town centre including the needs of businesses, landowners, traders and the community.

3 Proposals

3.1 Feedback from the statutory consultation of the SPD was received both electronically from members of the community as well as statutory consultees. There were twenty-four respondents in total of which three used the portal. The full list of consultees and their detailed comments are available to view on the Council's website. A summary of the main points of the consultation can be found in Appendix I.

4 Alternative Options Considered and Rejected

- 4.1 The alternative, having in place no SPD for Sittingbourne Town Centre, was considered. This alternative was rejected for the following reasons:
 - a. The aim is to achieve up to 850 dwellings in the town centre, therefore the document will be used by Development Management to assess planning applications and pre-applications providing 'material weight' for planning application assessments,
 - b. Having no SPD in place is likely to result in more time taken to assess each planning application as well as inconsistency between assessments depending on individual officers' assessment,
 - The SPD provides clarity of the objectives and physical form expected in the town centre with a clear long-term vision and is therefore beneficial to the future of the borough

5 Consultation Undertaken or Proposed

In some circumstances an SPD may require a Strategic Environmental Assessment (SEA) to assess whether there are likely to be any significant environmental effects. The Council has carried out a 'screening' of the Sittingbourne Town Centre SPD to determine whether a SEA and an assessment

under the Habitats Regulation Assessment (HRA) is required. Following consultation with the Environment Agency, Historic England and Natural England the Council have determined that the SPD does not require a SEA or Appropriate Assessment under the Habitats Regulations. The final version of the SEA/HRA Screening Report can be found in Appendix II.

5.2 A Supplementary Planning Document has is a formal consultation process as set out in the Statement of Community Involvement as follows:

Supplementary Planning Documents

Document and Stage	What WIII We Do	Who WIII We Consult	How Will We Consult			
Supplementary Planning Documents						
Stage 1: Prepare Supplementary Document (SPD) Evidence and Ideas are gathered, and alternative approaches are considered		We will consult with those individuals and bodies who are relevant to the successful implementation of the SPD. We may consult more widely if it is considered relevant and appropriate to do so.	This will depend on the type of SPD. The council will consider using one or more of the following methods: Correspondence by letter or email Workshops or focus groups Meetings Drop in events			
Stage 2: Publish draft Supplementary Planning Document The council is required to consult on the SPD. Publishing a draft provides opportunity to get comments on the document before it is finalised.	As a minimum, the council will comply with the relevant planning regulations We will consult for at least 6 weeks and make copies of the draft SPD available for inspection on the website and at the council's main office and other locations as appropriate to the type of SPD We will make all the comments received publicly available We will consider all representations received.	We will consult the specific, general and other bodies who are relevant to the topic of the SP being prepared. We will consult residents or persons carrying on business in the area where it is appropriate to	This will depend on the type of SPD. The council will consider using one or more of the following methods: Making documents available on the council's website and at inspection points Workshops or drop in events Correspondence through letters or emails Leaflets/Newsletters Targeted measures for hard to reach groups relevant to the topic of the SPD			
Stage 3: Adoption Once the council has taken into account	We will prepare a consultation statement	We will send a copy of the adoption statement				

comments and made any changes to the document, it will be adopted by the council's Cabinet. An independent examination is not required.	We will adopt the SPD, consultation statement and an adoption statement on the website These documents will also be available for inspection at the council offices and other locations as appropriate to the type of SPD	to any person who has asked to be notified of the adoption.	
--	--	---	--

5.3 The consultation that took place for the STC included the following:

Statutory Consultation

- Online Questionnaire—6 weeks.
- Hard copies of questionnaire made available at Libraries (subject to public health guidelines).
- Specifically contact Statutory Consultees, persons carrying out business and activity in the area and residents of the town centre 800 letters were issued advising of the consultation.
- Contact with journalists and the press.
- Alert the community that consultation is taking place through SBC's website, social media and letter drops.

Informal Consultation

- In 2021 meetings were held with landowners with sites of significant opportunity.
- 7th February to 21st March 2022 unmanned exhibition through-out the consultation period with a series of exhibition boards held in three town centre location including The Forum, Sittingbourne Library and Swallows Leisure centre before returning to The Forum again.
- Comments could be made on the council website, by email to Lpcomments@swale.gov.uk or by post to Planning Policy Team at Swale House.
- Due to deadlines, any feedback from the Planning and Transportation Policy Working Group will be tabled at the Policy and Resources Committee.

6 Implications

Issue	Implications	
Corporate Plan	This Local Plan supports the priority of the Council to build the right homes in the right places and supporting quality jobs for all.	
Financial, Resource and Property	The costs for the production of the SPD can be met from existing budgets.	
Legal, Statutory and Procurement	A Council minute confirming the adoption of the SPD will be required in order to ratify the document.	
Crime and Disorder	Improvements to Sittingbourne Town Centre, including new residential development and new employment opportunities, facilitate more people within the town centre which assists with crime prevention.	
Environment and Climate/Ecological Emergency	The Council has carried out a 'screening' of the Sittingbourne Town Centre SPD to determine whether a SEA and an assessment under the Habitats Regulation Assessment (HRA) is required. Following consultation with the Environment Agency, Historic England and Natural England the Council have determined that the SPD does not require a SEA or Appropriate Assessment under the Habitats Regulations. Planning applications will require their own environmental assessments on application.	
Health and Wellbeing	None identified at this stage	
Safeguarding of Children, Young People and Vulnerable Adults	None identified at this stage	
Risk Management and Health and Safety	None identified at this stage	
Equality and Diversity	None identified at this stage	
Privacy and Data Protection	None identified at this stage	

7 Appendices

- 7.1 The following documents are to be published with this report and form part of the report:
 - Appendix I: Sittingbourne Town Centre, Supplementary Planning Document -Statement of Consultation Report, June 2022.

- Appendix II: Sittingbourne Town Centre, Supplementary Planning Document -Strategic Environmental Assessment & Habitat Regulations Assessment Screening Report, December 2021.
- Appendix III: Sittingbourne Town Centre, Final Supplementary Planning Document, July 2022.

8 Background Papers

None



Sittingbourne Town Centre Supplementary Planning Document (SPD)

Statement of Consultation Report

June 2022

The Sittingbourne Town Centre - Supplementary Planning Document (SPD) Statement of Consultation Report

June 2022

Contents 1. Introduction 3 2. 3. 4. Summary of the Consultation Feedback of the SPD......5 5. Retail and business......5 Public realm, biodiversity and car parking......6 Environment 6 Housing......6

General......8

6. Summary of the Changes to the

SPD......Error! Bookmark not defined.

1. Introduction

With a view to scope the approaches for the future of Sittingbourne town centre in 2020 the Council held a workshop for Councillors. The findings formed the basis of a long-term strategic vision for Sittingbourne that meets the needs and aspirations of a broad range of users and stakeholders to achieve the ambition to shape a place where people want to live, work and spend their leisure time within an active high street.

2. The Supplementary Planning Document (SPD) Challenges

It is known that our town centres are changing - the way in which we shop, move, socialise and interact has changed and will continue to change even more in the wake of Covid-19. Town centres therefore need to adapt and reposition themselves in order that they continue to thrive and meet the needs of their local communities. Sittingbourne town centre requires refurbishment, regeneration and public realm investment. Like many smaller towns it has struggled in the recessionary period, suffering declining sales, footfall and closures. The Supplementary Planning Document (SPD) is a proactive plan to transform the place, looking not only to future retail and development, but to other uses and activities, that may draw people, enhance prosperity and improve the look, role and general feel of the town centre including the needs of businesses, landowners, traders and the community.

3. The Supplementary Planning Document Proposals

The Supplementary Planning Document was developed over 2021 and summarises the drivers for change as the follows:

- 1. **Residential** more residents in and around the Town Centre,
- 2. **Creative, cultural, social** historic environment, more culture, arts, creativity, health and education,
- 3. Employment employment creation and retention, and
- 4. **Events and activities** events, activities, family use, temporary pop-ups.

The aim was for a highly graphic explanatory document that should excite the community, provide guidance and certainty for the stakeholders such as landowners and set a steer with regards planning and design policy for the Council's Development Management role.

4. Statement of Community Involvement (SCI) adopted 2018

A Supplementary Planning Document has is a formal consultation process as set out in the Statement of Community Involvement as follows:

Supplementary Planning Documents

Document and Stage	What Will We Do	Who Will We Consult	How Will We Consult			
Supplementary Planning Documents						
Stage 1: Prepare Supplementary Document (SPD) Evidence and Ideas are gathered, and alternative approaches are considered		We will consult with those individuals and bodies who are relevant to the successful implementation of the SPD. We may consult more widely if it is considered relevant and appropriate to do so.	This will depend on the type of SPD. The council will consider using one or more of the following methods: Correspondence by letter or email Workshops or focus groups Meetings Drop in events			
Stage 2: Publish draft Supplementary Planning Document The council is required to consult on the SPD. Publishing a draft provides opportunity to get comments on the document before it is finalised.	As a minimum, the council will comply with the relevant planning regulations We will consult for at least 6 weeks and make copies of the draft SPD available for inspection on the website and at the council's main office and other locations as appropriate to the type of SPD We will make all the comments received publicly available We will consider all representations received.	We will consult the specific, general and other bodies who are relevant to the topic of the SP being prepared. We will consult residents or persons carrying on business in the area where it is appropriate to	This will depend on the type of SPD. The council will consider using one or more of the following methods: Making documents available on the council's website and at inspection points Workshops or drop in events Correspondence through letters or emails Leaflets/Newsietters Targeted measures for hard to reach groups relevant to the topic of the SPD			
Stage 3: Adoption Once the council has taken into account	We will prepare a consultation statement	We will send a copy of the adoption statement				
comments and made any changes to the document, it will be adopted by the council's Cabinet. An independent examination is not required.	We will adopt the SPD, consultation statement and an adoption statement on the website These documents will also be available for inspection at the council offices and other locations as appropriate to the type of SPD	to any person who has asked to be notified of the adoption.				

The consultation that took place for the STC included the following:

Statutory Consultation

- Online Questionnaire— 6 weeks.
- Hard copies of questionnaire made available at Libraries (subject to public health guidelines).

- Specifically contact Statutory Consultees, persons carrying out business and activity in the area and resident's of the town centre 800 letters were issued advising of the consultation.
- Contact with journalists and the press.
- Alert the community that consultation is taking place through SBC's website, social media and letter drops.

Informal Consultation

- In 2021 meetings were held with landowners with sites of significant opportunity.
- 7th February to 21st March 2022 unmanned exhibition through-out the consultation period with a series of exhibition boards held in three town centre location including The Forum, Sittingbourne Library and Swallows Leisure centre before returning to The Forum again.





Exhibition at The Forum

 Comments could be made on the council website, by email to <u>Lpcomments@swale.gov.uk</u> or by post to Planning Policy Team at Swale House.

Future Programme

September 2022 – SPD Consultation report to Planning & Transport Policy Working Group and Policy & Resources Committee, and

Autumn 2022 - adoption of the SPD by Full Council.

5. Summary of the Consultation Feedback of the SPD

Feedback was received both electronically from members of the community as well as statutory consultees. There were twenty-four respondents in total of which three used the portal. The full list of consultees and their detailed comments are available to view on the Council's website. A summary of the main points is as follow:

Retail and business

The feedback on the retail offer in Sittingbourne is polar from recognising that the town should play to it's strengths which lies in budget shopping whilst also having the ambition for "specialty retail" and the café culture, flexible working space, improved street market, art galleries, event space and

night-time economy. However, there is a consistent message to stop empty shops and prevent the rate of loss of businesses to out-of-town shopping and neighbouring towns and cities.

It is suggested that the Council must play a larger role in addressing supply/demand imbalance. Incentivise opportunities for retailers to come into the town centre by reducing Business Rates, the Council purchasing leases on shops and renting them out according to the retail needs of the town.

Rodmersham Town Council feedback the following: "residents constantly tell us they want nice cafes, good quality clothing boutiques, specialist shops on their doorstep, shops where local food is sold etc. as they no longer want to drive to towns further away we want an attractive town with good quality retail."

Public realm, biodiversity and car parking

There is large support for overall public realm improvements, 'greening', tree planting and a storm water drainage strategy through the town centre although there is also scepticism that it can be achieved. Particular support is for the provision of street tree planting throughout the Spring Street, High Street, St Michael's Avenue, Avenue of Remembrance, Central Avenue, Eurolink Way and Bell Road open space as well as the provision of space for wildflower meadows, wildlife ponds etc. A request for clarity over the funding of public realm improvements, such as \$106, is required.

There is concern about the loss of car parking both in the car parks and on-street with some call for cheaper or more free car parking. There is particular concern that the loss of free parking on Avenue of Remembrance will lead to an increase in parking on Albany Road and Connaught Road for example, however, free parking in the town centre should not be an option as there is plenty of well priced car parking available in the town centre. Residents request continuation of free public toilet access.

Environment

Better explanation of "climate change and ecological emergency" required.

Housing

Despite some support for the need for more housing, especially affordable, there is concern that more housing will increase the strain on local resources especially roads and medical facilities. More hospitals and school needed to cope with the increase and this needs to come before homes are built.

The overall support for more housing in the town centre, to take the pressure off of green field development in our countryside, is both as mixed-use schemes and through conversion of upper floors of retail but care to be taken so as not to replace retail with residential.

Town centre living needs to be a good mix of rented/private but also across the budgets including high end and also with a good proportion of disabled and elderly accommodation. Key worker accommodation should also be provided in the town centres.

Sport England is supportive of the objectives of the SPD, however they recommend a further objective that enables people to live an active and healthy lifestyle.

Mixed use

There is mixed support for the new mixed-use development at Bourne Place and for the proposed Community Quarter on Central Avenue as well as improvements around The Forum. The scepticism relates to the need to get the type of uses right, in the right place with the correct supporting infrastructure. For example, a consultee fed back that "the area at the back of Wilkos should be made better use of economically and visually". In addition, encouraging economic activity not just food and beverage but late opening shops, art galleries, exhibitions, events etc and encourage footfall would make the town centre feel more vibrant and lived in.

There is support for new health facilities in a range of forms in the town centre from a new hospital, to GPs surgery to CCG facilities and so forth. In addition, there is support for new community facilities due to the loss of Phoenix House. Appleyard currently functions as a meeting place for community groups but concern is expressed about the role of Applyard as a community centre. There is also mixed support, both for and against, for an adult education centre.

Across the board there is positive support for the promotion of heritage in the town especially for it's role in revitalisation of the town centre. It really important the SPD reflects the new Sittingbourne Conservation Area Character Appraisal 2011 and its new boundaries. A specific Heritage and Visitor Centre is requested by some.

Movement

The largest current complaint regards too much traffic congestion in the town centre with new development equated with further grid-lock and bottle-necks in the future as summarised as follows: "aspirations for people to walk, cycle or take a bus are laudable but in truth people have cars and need to get from one end of town to another". Specific support for improvements to St Michael's Road, Avenue of Remembrances and Central Avenue and to Eurolink Way must be carried out in conjunction involving wider highways strategy for the town involving alternative routes, measures to restrict HGVs etc

However other consultees identify the benefit of improvements to public transport, such as real-time bus information; provision of good, safe cycle routes particularly with electric cycles; overall support for the "20 minute neighbourhood concept" for the town with improvements to pedestrian movement especially where crossing the railway and improvements to the alleys provide an important pedestrian network as well as having a role in economic regeneration where promoted for use by the businesses such as creative industries.

Concern is expressed that, despite Sittingbourne being an historic town and in need of beautification coupled with the Council's strategy for biodiversity opportunity as an element of the Climate Emergency, it should not be at the expense of vehicular access or on-street parking spaces facilitating passing trade for retailers on the High Street therefore, the request is to ensure continued ability to drive through and park short-term in the High Street. However,

National Highways request the Council add National Highways and Kent County Highways as key stakeholders. The SRN impacts of an additional 850 dwelling in/around the town centre as part of the new Local Plan will need to be assesse

General

There is an overall majority support expressed for the SPD and the vision set out within the document with strong support for the accompanying extensive objectives. However, two respondents expressed concern that the plan is 'divorced from reality'.

Due to the historic nature of the town and it's important role within the borough, there is support for commitment to high quality design as set out in the document. However, there is a request to be more specific with building heights and landmarks with a suggestion of 6-8 storeys and an emphasis on how actual building heights can be determined through the DM process.

To prevent antisocial behaviour a request is made to ensure a visible Police presence (not part-time PCSOs).

Lastly, important planning comments include that a future CIL charge shouldn't render the aims and objectives of the SPD unviable and the SPD will need to coordinate with the emerging Local Plan.

Summary of the Changes to the SPD

The number of changes proposed to the SPD as a result of the consultation is minimal. A summary of the respondent and any resulting changes is as follows:

Clarification of National Planning Policy Framework reflected in change to text as follows:

4.1 The NPPF identifies that planning policies should define the extent of town centres and the primary shopping area. The only change to the Town Centre Boundary is minor and removes residential terraces on Park Road.

SBC Heritage Officer – Conservation Area now includes East Street. Historic England have good relevant reference documents to be referred to. *Conservation Area and Listed Buildings* plan to be updated to reflect new Conservation Area. Text changes as follows:

- 9.3 The Conservation Area has been extended to include East Street.
- 9.4 The documents "Places Strategy" 2019 <u>HE Places Strategy (historicengland.org.uk</u> and "Streets for All" 2018 https://historicengland.org.uk/images-books/publications/streets-for-all/heag149-sfa-national/ both by Historic England have been prepared in accordance with the Historic England 'Place making Strategy Brief' (Dec 2017) and 'Place making Strategy Project Design' 2018) and with reference to the 'Wellbeing and the Historic Environment' report 2018 providing a wealth of useful guidance with examples of good design.

Cllr Rowles – new wording regarding No 34 High Street to reflect cultural activities undertaken under the new lease by Swale Media Arts Centre CIC. Text changes as follows:

19.5 Sittingbourne has cultural facilities within the town centre including the Avenue Theatre on Central Avenue, the heritage centre within the Forum, a local museum on East Street and the cultural centre No.34 The High Street. Further investigation into future opportunities for cultural facilities is required building on existing town centre facilities and the new Dolphin Barge Museum on the Creek.

Development Management Officers - Clarification of the building height policy requested. Text changes as follows:

- 31.1 Bullet 2. Medium height buildings will be accommodated to the north and south of the town centre and around Central Avenue. Appropriate heights are likely to be between four and six storeys.
- 31.1 Additional bullet 6. Applications will include a 3-D massing and building height study to explain and justify the building heights in the context of the submission site, the existing built form and any other submissions within the town centre within the public arena such as Planning Applications and Swale Rainbow Homes Ltd data.

Active Travel Officer – Use of the High Street by vehicles, bicycles and pedestrians. Text changes as follows:

33.1. Add the following additional text: In the future further review and consultation of closing the High Street to vehicular traffic at different times of the day and evening will be undertaken.

Network Rail – include proposals for some form of footbridge from north Sittingbourne to the railway station. Text changes as follows:

33.2 Bullet 5. A particular challenge is the pedestrian and cycle connectivity to the town centre and railway station to and from the north via Crown Quay Lane and Milton Road as the railway line is a barrier to movement. To facilitate better use of the railway station by residents from the new residential developments in the north and by people accessing Eurolink, Ridham and Kemsley for employment Network Rail are planning improvements to pedestrian and cycle movement below the railway line bridges and provision of a pedestrian footbridge over the railway line from the north to better access the railway station. Similarly, to St Michael's Road, Eurolink Way will be more pedestrian and cycle friendly with new tree-lined, wider provision to encourage people to walk in the north of the railway line.





Draft Sittingbourne Town Centre Supplementary Planning Document

Strategic Environmental Assessment & Habitat Regulations Assessment

Screening Report

December 2021

Contents

1.	Introduction	1
	Purpose of Report	1
2.	Legislative Background	1
	Strategic Environmental Assessment (SEA)	1
	Habitat Regulation Assessment (HRA)	2
3.	Swale Local Plan	2
4.	Town Centre SPD	2
5.	SEA Assessment	3
	Assessment	3
	Screening Outcome	8
6.	HRA Screening	8
	Screening Outcome	8
7.	Determination	8
Αŗ	opendix 1: Policy ST5 of the adopted Swale Local Plan (2017)	10
Αŗ	opendix 2: SPD Area	11
Αŗ	opendix 3: Statutory Body Responses	12

1. Introduction

Purpose of Report

- Swale Borough Council (SBC) are in the process of preparing a draft Sittingbourne Town Centre 1.1. Supplementary Planning Document (SPD).
- The purpose of the SPD is to provide additional advice and guidance on the implementation of Policy ST5 1.2. (The Sittingbourne area strategy) of the Swale Local Plan (Bearing Fruits 2031) (SLP) as it applies to Sittingbourne town centre. The SPD does not allocate sites or set policy.
- 1.3. The purpose of the screening report is to determine whether or not the SPD requires a Strategic Environmental Assessment (SEA) in accordance with the European Directive 2001/42/EC and associated Environmental Assessment of Plans and Programmes Regulations 2004.
- The report will also screen whether the SPD requires a Habitat Regulations Assessment (HRA). A HRA is 1.4. required if it is deemed that likely adverse significant effects may occur on protected European Sites (also known as Natura 2000 sites and Habitats Sites¹), as a result of the implementation of a plan or project.

2. **Legislative Background**

Strategic Environmental Assessment (SEA)

- 2.1. The basis for Strategic Environmental Assessments and Sustainability Appraisal legislation is European Directive 2001/42/EC and was transposed into English law by the Environmental Assessment of Plans and Programmes Regulations 2004, or SEA Regulations². Detailed guidance of these regulations can be found in the Government publication 'A Practical Guide to the Strategic Environmental Assessment Directive' $(ODPM 2005)^3$.
- 2.2. Section 19 of the Planning and Compulsory Purchase Act 2004 requires local planning authorities to carry out a sustainability appraisal (SA) for any documents that can form part of a local plan. It is considered best practice for the SA to incorporate the requirements of the SEA. There is no legal requirement for an SPD to have a SA; this is reflected in the Planning Practice Guidance⁴.
- However, the PPG goes on to state⁵ that a SEA may in exceptional circumstances be required where an SPD 2.3. is likely to have significant environmental effects that have not already been assessed during the preparation of a Local Plan. In addition, the PPG states that a SEA is unlikely to be required where an SPD deals only with a small area at local level, unless it is considered that there are likely to be significant environmental effects.
- 2.4. The Town Centre SPD sets out design and heritage considerations within a specific area at a local level identified in the SLP. The Council must, therefore, determine whether the SPD is likely to have significant environmental effects that have not already been assessed during the preparation of the Local Plan. This

1

¹ National Planning Policy Framework (NPPF), 2021

² The UK left the EU on 31st January 2020. The SEA Regulations, which previously implemented the requirements of the SEA Directive in England, will continue to apply as before unless and until new legislation is introduced.

https://assets.publishing.service.gov.uk/government/uploads/system/uploads/attachment_data/file/7657/practicalguidesea.pdf

⁴ Paragraph: 005 Reference ID: 11-005-20190722 Planning Practice Guidance (Strategic environmental assessment and sustainability appraisal), revised 22 07 19

⁵ Paragraph: 008 Reference ID: 11-008-20140306 Planning Practice Guidance (Strategic environmental assessment and sustainability appraisal), revised 06 03 2014 Page 29

is done through a screening assessment. If the screening assessment indicates that there could be significant effects, an SEA is needed.

Habitat Regulation Assessment (HRA)

2.5. The need for an HRA is set out in articles 6(3) and 6(4) of the EU Habitats Directive and by regulation 63 of the Conservation of Habitats and Species Regulations 2017 (as amended), which require that any plan or project likely to have a significant effect upon the integrity of a European site (Special Area of Conservation, Special Protection Area or Ramsar Site) must be subject to an appropriate assessment.

3. Swale Local Plan

- 3.1. The SLP was adopted in July 2017. The SLP seeks to support the regeneration and environmental enhancement of central Sittingbourne with a focus on the town centre with Policy ST5 (The Sittingbourne area strategy) providing the policy framework to achieve this. The wording of the policy can be found at Appendix 1.
- 3.2. The SLP was subject to a full Sustainability Appraisal, which included SEA assessment, and an HRA was also undertaken⁶. Where appropriate these documents are referenced in the assessment of likely significant effects.
- 3.3. The Local Plan is currently being reviewed. The emerging Local Plan (LPR) is seeking to continue the current policy approach of promoting the regeneration of the town centre (Policy Regen 2 Sittingbourne Town Centre). A pre-submission version of the Plan was published for consultation under Regulation 19 in February 2021, which was subject to SEA and HRA assessment⁷. Although the Council have decided not to proceed with this version of the Local Plan it nevertheless shows the direction of travel in respect of the policy approach to Sittingbourne Town Centre. Where appropriate, the LPR SEA and HRA are referenced in the assessment of likely significant effects. Following the adoption of the LPR, the SPD will need to be reviewed to ensure it remains consistent with the new Plan and effectively supplements relevant policies.

4. Town Centre SPD

4.1. The Sittingbourne Town Centre SPD provides a design led approach to regeneration, setting out additional guidance and principles of development, including the design principles that would apply on an individual site/area basis, and identifies opportunity areas for environmental enhancement within the town centre boundary.

4.2. The SPD is structured as follows:

- Introduction outlines the purpose of the SPD, planning context and the issues to be addressed in the area covered by the SPD
- Vision and objectives outlines a vision and objectives for Sittingbourne Town Centre
- Key development principles /zones outlines development principles in respect of land uses, frontages, building height, gateways/hubs, movement, parking, public realm, green spaces, design

⁶ https://swale.gov.uk/planning-and-regeneration/local-plans/adopted-local-plan-for-swale

⁷ https://swale.gov.uk/planning-and-regeneration/local-plans/local-plan-review/public-consultation#h2

- quality and the urban design requirements for five zones within the town centre that offer the opportunity for significant improvements to be achieved
- · Implementation, delivery and funding
- 4.3. The SPD will be of particular use to landowners, developers, occupiers and others looking to bring forward development proposals or undertake improvements within the area covered by the SPD as a framework against which to judge the suitability of proposals and the standards of design expected.
- 4.4. The SPD largely covers the Sittingbourne Town Centre as defined in the SLP but has slightly amended boundaries to include immediately adjoining areas. This is to enable a more comprehensive approach to the opportunities for enhancement in these areas. The area covered by the SPD is shown in Appendix 2.

5. SEA Assessment

Assessment

5.1. The diagram in Figure 1 illustrates the process for screening a planning document to ascertain whether a full SEA is required.

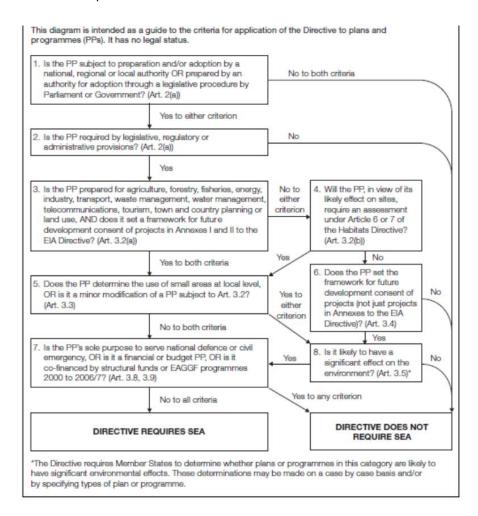


Figure 1: Application of the SEA Directive to Plans and Programmes

5.2. Table 1 shows the assessment of whether the SPD will require a full SEA. The questions below are drawn from the diagram in Figure 1 which sets out how the SEA Directive should be applied.

Stage		Y/N	Reason
1.	Is the PP (plan or programme) subject to preparation and/or adoption by a national, regional or local authority OR prepared by an authority for adoption through a legislative procedure by Parliament or Government? (Art.2(a))	Y	The Town Centre SPD will be prepared and adopted by Swale Borough Council. The preparation of the SPD will be in accordance with the Town and Country Planning (Local Planning) (England) Regulations 2012 (as amended).
2.	Is the PP required by legislative, regulatory or administrative provisions? (Art. 2(a))	N	The preparation of an SPD is optional; there is no legislative, regulatory or administrative requirements to prepare an SPD. However, once adopted it will supplement Policy ST5 in the SLP and will be a material consideration in planning decisions. Therefore, it is considered necessary to answer the following questions to determine whether the SPD is likely to have significant environmental effects and whether an SEA is required.
3.	Is the PP prepared for agriculture, forestry, fisheries, energy, industry, transport, waste management, water management, telecommunications, tourism, town and country planning or land use, AND does it set a framework for future development consent of projects in Annexes I and II to the EIA Directive? (Art 3.2(a))	Y	The SPD is prepared for town and country planning purposes. It supplements SLP Policy ST5 by providing more detailed guidance on how this policy will be implemented.
4.	Will the PP, in view of its likely effect on sites, require an assessment for future development under Article 6 or 7 of the Habitats Directive? (Art 3.2(b))	N	A separate HRA screening assessment has been undertaken and can be found in Section 6 of this report.
5.	Does the PP determine the use of small areas at local level, OR is it a minor modification of a PP subject to Art 3.2? (Art 3.3)	Υ	The SPD will be a material consideration in determining planning applications within the area covered by the SPD, supporting the SLP through the provision of more detailed guidance.
6.	Does the PP set the framework for future development consent of projects (not just projects in Annexes to the EIA Directive)? (Art 3.4)	N	The framework for future developments is provided through the SLP (or as reviewed through the LPR), not the SPD.
7.	Is the PP's sole purpose to serve the national defence or civil emergency, OR is it a financial or budget PP, OR is it cofinanced by structural funds or EAGGF programmes 2000 to 2006/7? (Art 3.8, 3.9)	N	The SPD does not deal with these issues.
8.	Is it likely to have a significant effect on the environment? (Art 3.5)	N	The assessment of likely significant effects are considered in more detail in Table 2

5.3. Criteria for determining the likely significance of effects referred to in Article 3(5) of Directive 2001/42/EC are set out below.

- 1. The characteristics of plans and programmes, having regard, in particular, to
 - the degree to which the plan or programme sets a framework for projects and other activities, either with regard to the location, nature, size and operating conditions or by allocating resources,
 - the degree to which the plan or programme influences other plans and programmes including those in a hierarchy,
 - the relevance of the plan or programme for the integration of environmental considerations in particular with a view to promoting sustainable development,
 - environmental problems relevant to the plan or programme,
 - the relevance of the plan or programme for the implementation of Community legislation on the environment (e.g. plans and programmes linked to wastemanagement or water protection).
- Characteristics of the effects and of the area likely to be affected, having regard, in particular, to
 - the probability, duration, frequency and reversibility of the effects,
 - the cumulative nature of the effects,
 - the transboundary nature of the effects,
 - the risks to human health or the environment (e.g. due to accidents),
 - the magnitude and spatial extent of the effects (geographical area and size of the population likely to be affected),
 - the value and vulnerability of the area likely to be affected due to:
 - special natural characteristics or cultural heritage,
 - exceeded environmental quality standards or limit values, intensive land-use,
 - the effects on areas or landscapes which have a recognised national, Community or international protection status
 - intensive land-use.
 - the effects on areas or landscapes which have a recognised national, Community or international protection status.

Source: Annex II of SEA Directive 2001/42/EC

5.4. Table 2 below looks at the likelihood for the SPD to have significant effects on the environment.

	Characteristics of the plans and programmes, having regard, in particular to:	Is there a significant environmental impact?	Justification
1a	The degree to which the plan or programme sets a framework for projects and other activities, either with regard to the location, nature, size and operating conditions or by allocating resources	N	The SPD will help implement Policy ST5 of the SLP, which provides the overarching framework for development in Swale through the provision of additional guidance. The SDP does not itself allocate resources, but it will help secure resources for the delivery of development and enhancement proposals within Sittingbourne Town Centre. The SLP has been subject to SEA as a matter of course.
1b	The degree to which the plan or programme influences other plans and programmes including those in a hierarchy	N	An SPD is the lowest tier of local development documents, which does not influence other plans and programmes. Rather it supports the implementation of policies of the higher tier plan, the SLP. It is not, therefore, considered that the Sittingbourne Town Centre SPD will influence other plans and programmes.

	Characteristics of the plans and programmes, having regard, in particular to:	Is there a significant environmental impact?	Justification
1c	The relevance of the plan or programme for the integration of environmental considerations in particular with a view to promoting sustainable development	N	The SPD is designed to have a positive effect by providing more detail and guidance to support policies within the SLP. The SPD identifies the opportunities for environmental enhancement with the Town Centre and provides guidance on improving the public realm, greening public spaces and provision of new green spaces and encouraging active travel within the Town Centre The SEA of the SLP identified positive effects on the environment in relation to the SPD 'parent' Policy ST5.
1d	Environmental problems relevant to the plan or programme	N	The SPD will not introduce or exacerbate any environmental problems. It has the potential to have a positive impact through enabling well designed development and identifying opportunities for environmental enhancements.
1e	The relevance of the plan or programme for the implementation of [European] Community legislation on the environment (for example, plans and programmes linked to waste management or water protection)	N	The SPD is not directly relevant to the implementation of European Community legislation on the environment. It does, however, support the implementation of a higher plan at a local level and the SLP has had regard to such legislation.

2.	Characteristics of the effects and of the area likely to be affected, having regard, in particular to:	Is there a likely significant environmental impact?	Justification
2a	The probability, duration, frequency and reversibility of the effects	N	The SPD is anticipated to have positive long term effects by providing additional design guidance to supplement the policies of the SLP.
2b	The cumulative nature of the effects	N	As the SLP SEA expects overall positive impacts to arise from Policy ST5 to which the SPD relates, cumulative effects within the SPD area are anticipated to be beneficial.
2c	The trans-boundary nature of the effects	N	As the SPD is related to a specific boundary within the borough, it is not expected that any cross-boundary impacts will arise.

2.	Characteristics of the effects and of the area likely to be affected, having regard, in particular to:	Is there a likely significant environmental impact?	Justification
2d	The risk to human health or the environment (for example, due to accidents)	N	It is not envisaged that there will be any risks to human health or the environment arising from the implementation of this SPD, rather it seeks to lead to improvements in these areas, for example through the provision of guidance on greening of public spaces and measures to support active travel.
2e	The magnitude and spatial extent of the effects (geographical area and size of the population likely to be affected)	N	As the SPD is applicable only to the defined area the effects will be felt at a local scale. The SPD will directly benefit residents, businesses and visitors to the Town Centre through supporting town centre and improvements in environmental quality.
2f	The value and vulnerability of the area likely to be affected due to: i) Special natural characteristics or cultural heritage; ii) Exceeded environmental quality standards or limit values; iii) Intensive land use	N	There are a number of heritage assets within Sittingbourne Town Centre. The SPD supports the implementation of SLP Policy ST5 and will not be able to set policy related to specific land uses. The SLP SEA noted that the implementation of Policy ST5 was not expected to result in adverse effects. In terms of biodiversity, the SLP HRA noted that Policy ST5 did not have direct HRA implications, other than the possible general contribution to recreational activity in the North Kent European sites applicable to all new housing within 6km. In common with all new residential development within 6km of the SPA, any housing development within the area covered by the SPD would be required to make a SAMMS contribution (Policy CP7 of the SLP). The HRA of the emerging LPR noted that Policy Regen 2 had no HRA implications as no linking impact pathways were present.
2g	The effects on areas or landscapes which have a recognised national, community or international protection status	N	None identified. Any applications for development will be required to satisfy the relevant policies for protection of the character of the area before permission is granted.

Screening Outcome

- 5.5. The policy that the SPD will supplement in the SLP has been subject to SEA/SA, which concluded that there will be no significant environmental effects. The SEA/SA concluded that positive impacts could be expected for social and economic objectives and that neutral or positive impacts could be expected for environmental objectives: the exception was biodiversity where the effects were unclear. As the SPD is not setting new policy or allocating sites but only supplementing and providing further guidance to support the implementation of existing policies, it is considered that the conclusions of the SLP SEA/SA remain relevant.
- 5.6. On the basis of the assessments set out in Table 1 and Table 2 and taking into account the SEA/SA undertaken at a higher level, it is concluded that the Sittingbourne Town Centre SPD is unlikely to have any significant effects on the environment and a full SEA is not required.

6. HRA Screening

- 6.1. The SLP has been subject to HRA, assessing all the policies in the Plan. The HRA assessed a variety of impact pathways linking the SLP to internationally designated sites. The HRA found that in respect of ST5 (Sittingbourne Area Strategy) there was the potential for residential development to contribute to recreational activity in the North Kent European sites and have a significant effect on the sites as a result of increased recreational disturbance.
- 6.2. In accordance with the Bird Wise North Kent Mitigation Strategy⁸ residential development within 6km of the North Kent Bird sites, which includes the Swale SPA, could result in an adverse effect on the integrity of the site as a result of increased recreational pressure. As such, to ensure no adverse effects on the integrity of the designated site occurs, all residential development (where there is a net increase in dwellings) within 6km of the SPA will be required to make a financial contribution to the Strategic Access Management and Monitoring Strategy (SAMMS). The requirement for SAMMS contributions is set out in Policy CP7 of the SLP. In the event a financial contribution to SAMMS is not made or it is demonstrated how different bespoke mitigation can adequately reduce any likely significant effects, then any planning applications would be refused.

Screening Outcome

6.3. The SPD has been prepared to provide additional guidance to support the implementation of existing SLP policies within Sittingbourne Town Centre setting out design and other qualitative criteria; it does not present new policies or development allocations. As the 'parent' policy has already been assessed in the SLP HRA and having regard to the scope of the SPD, it is considered that the guidance contained in the Sittingbourne Town Centre SPD is not likely to have any significant effects on European Sites and, therefore, appropriate assessment is not required.

7. Determination

- 7.1. Before the Council made a formal determination, there is a requirement to consult the three statutory consultation bodies designated in the regulations: Historic England, Environment Agency and Natural England.
- 7.2. Consultation on the Screening Report was carried out with the three bodies in November 2021. The three consultation bodies agreed with the conclusions of the Screening Report. The consultation responses received are provided in Appendix 3.

⁸ https://birdwise.org.uk/wp-content/uploads/2018/02/Mitigation-Strategy.pdf

Strategic Environmental Assessment & Habitat Regulations Assessment Screening Report for Draft Sittingbourne Town Centre Supplementary Planning Document

- 7.3. Swale Borough Council are of the opinion, therefore, that an environmental assessment of the Sittingbourne Town Centre SPD is not required as it is unlikely to have significant environmental effects.
- 7.4. It is also the Council's opinion that a full Habitats Regulations Appropriate Assessment is not required, as the Sittingbourne Town Centre SPD is unlikely to have a significant effect on any designated sites.
- 7.5. This determination is made on the 16th December 2021.

Strategic Environmental Assessment & Habitat Regulations Assessment Screening Report for Draft Sittingbourne Town Centre Supplementary Planning Document

Appendix 1: Policy ST5 of the adopted Swale Local Plan (2017)

Policy ST 5

The Sittingbourne area strategy

Within the Sittingbourne area, the town is the principal urban centre and focus for the main concentration of developments in and adjacent to the town. Development proposals will, as appropriate:

- Increase the supply and quality of employment provision at 'Existing Strategic Employment Sites'
 or at allocations, or within the town centre regeneration area, where the need for office floorspace
 can be additionally met. Unanticipated needs that cannot be met at these or other existing
 employment sites, will be permitted at locations close to the A249 in accordance with Local Plan
 policies:
- 2. Ensure the vitality of Sittingbourne town centre, as appropriate, by:
 - enhancing its retail offer and attractiveness to secure local spending and jobs, whilst providing improved spaces, better north-south links and buildings of architectural excellence;
 - b. providing a wider range of services, including transport, education, health, leisure and cultural facilities:
 - enhancing secondary areas of the town within West Street, Dover Street, Cockleshell Walk and East Street;
 - d. enhancing local character, heritage and the built environment by either working with the grain and focus of the A2 or aiding the rediscovery of Milton Creek;
 - safeguarding and expanding the network of urban green space and street trees within and beyond the centre; and
 - f. adding to the mix of uses within the town centre to increase its vitality and viability.
- Support, as required, improved connections to the A249 and M2 from west Sittingbourne and, in the longer term, the completion of the Sittingbourne Northern Relief Road to the A2;
- Provide housing/mixed uses within the Sittingbourne town centre regeneration or at other sites within urban and village confines, or as extensions to settlements, where indicated by proposed allocations:
- Create, where appropriate, mixed use and healthy communities and address disparities and housing market variances between communities north and south of the A2 through high quality design, new facilities and new jobs as appropriate;
- Maintain the Individual character and separation of important local countryside gaps around Sittingbourne in accordance with Policy DM 25 and within the A2 corridor to the west of the town through to Rainham;
- Reduce levels of deprivation in the most deprived wards and facilitate as required, increased capacity in infrastructure and services;
- Where possible, achieve net gains in biodiversity and natural/semi-natural greenspace at development sites, especially within allocations to the north-west, south-west and east of the town and at Milton Creek and Iwade;
- In accordance with Policy CP 7, minimise and mitigate impacts on internationally designated sites for biodiversity, including, from developments within 6 km of an SPA, contributions toward the North Kent Strategic Access Management and Monitoring Strategy (SAMMS);
- 10. Improve the condition and quality of landscapes in the area, especially those in poor condition and ensure that development is appropriate to landscape character and quality, especially within landscape designations and areas with low or moderate capacity to accommodate change;
- Unless allocated by the Local Plan, avoid the loss of high quality agricultural land in accordance with Policy DM 31;
- Are consistent with local air quality action plans for NewIngton High Street, Teynham Greenstreet, St. Paul's and East Street and bring forward innovative proposals for mitigation of adverse impacts;
- Conserve and enhance the historic and special interests of the town, coast, its rural area and landscapes; and
- Are appropriate to the level of risk from climate change, flooding and coastal change, especially where subject to Policy DM 23 on coastal change management.

Strategic Environmental Assessment & Habitat Regulations Assessment Screening Report for Draft Sittingbourne Town Centre Supplementary Planning Document

Appendix 2: SPD Area



Strategic Environmental Assessment & Habitat Regulations Assessment Screening Report for Draft Sittingbourne Town Centre Supplementary Planning Document

Appendix 3: Statutory Body Responses

Consultation	Consultation Response
Body	
Natural England (dated 08/12/21)	Summary of Natural England's Advice NO OBJECTION Based on the plans submitted, Natural England considers that the proposed supplementary planning document (SPD) will not have significant adverse impacts on designated sites and has no objection.
	Natural England's further advice on designated sites/landscapes and advice on other natural environment issues is set out below.
	Additional Information Strategic Environmental Appraisal Planning Practice Guidance sets out that supplementary planning documents do not require a sustainability appraisal. But may in exceptional circumstances require a strategic environmental assessment if they are likely to have significant environmental effects that have not already been assessed during the preparation of the relevant strategic policies.
	Natural England note that the SPD provides further guidance relating to adopted Swale Local Plan Policy ST5. It is explained in Swale Borough Council's assessment that, as the SPD is not setting new policy or allocating sites but only supplementing and providing further guidance to support the implementation of existing policies, it can be screened from further assessment. Natural England concurs with this view that the Sittingbourne Town Centre SPD is unlikely to have any significant effects on the environment and a full SEA is not required.
	Habitat Regulations Assessment Natural England notes that Swale Borough Council, as competent authority under the provision of the Habitats Regulations, have through this draft Screening Report, screened whether the SPD requires a Habitat Regulations Assessment (HRA). A HRA is required if it is deemed that likely adverse significant effects may occur on protected European Sites as a result of the implementation of a plan or project.
	The draft Screening Report sets out that the adopted Swale Local Plan was subject to a Habitats Regulation Assessment which assessed all the policies in the adopted Plan.
	Natural England notes that the SPD does not allocate sites or set polices, but instead provides additional advice and guidance on the implementation of Policy ST5 (The Sittingbourne area strategy) of the adopted Swale Local Plan (Bearing Fruits 2031) adopted on 26 July 2017.
	Your authorities assessment concludes that the SPD can be screened out from further stages of assessment because significant effects are unlikely to occur, either alone or in combination. On the basis of the information provided, Natural England concur with Swale Borough Council's assessment that the guidance contained in the SPD is not

Strategic Environmental Assessment & Habitat Regulations Assessment Screening Report for Draft Sittingbourne Town Centre Supplementary Planning Document

	likely to have any significant effects on European Sites and that, therefore, an appropriate assessment is not required.
	Final Comments Should the proposal change, please consult us again.
Historic England (dated 14/12/21)	In light of the Environmental Assessment of Plans and Programme Regulations 2004, our view is that a SEA <u>is not</u> required in this instance for the reason set out in paragraph 5.6 of the Screening Report.
Environment Agency (dated 16/12/21)	We concur with the conclusions of the Screening Report.







The Sittingbourne Town Centre Supplementary Planning Document (SPD)

Contents

SECTION	PAGE	
1 Introduction	3	
2 The Process	4	
17 Sittingbourne Town Centre Vision	20	
18 Objectives for Retail	21	
19 Objectives for Culture, Food & Beverage and Leisure	23	
20 Objectives for Public Space, Physical Environment and Heritage	24	
21 Objectives Economy including Creative Economy	25	
23 Objectives for Community Infrastructure	27	
24 Objectives for Town Centre Living	28	
25 Spatial Strategy		
26 Retail, F&B, leisure and social infrastructure policy	31	
27 Residential policy	33	
28 Employment policy	33	
29 Alleys policy	34	
30 Perimeter blocks and active frontage	34	
31 Building height	35	
32 Gateways, hubs and landmarks	36	
33 Walking, cycling	37	
34 Public transport	38	
35 Parking and servicing	39	
36 Public realm	40	
37 New green spaces	42	
38 Design quality – architectural standards	42	
39 Respect Heritage	43	
41 Sustainability	45	
Districts	45	
42 High Street and West Street	45	
43 East Street, Bell Road and Crown Quay Lane	48	
44 Central Avenue and Avenue of Remembrance	51	
45 St Michael's Road and Bourne Place	54	
46 Eurolink Way	58	
47 Delivery	59	
48 Funding	60	

1. Introduction

1.1 The pandemic has forced the adoption of new ways of living and working which will impact how Swale's towns look and operate in the future. The impact will be felt in new homes that are planned for the Borough and across all work sectors from distribution centres to offices, from retail to local small businesses and at home. Coupled with climate change this presents an opportunity for Swale to respond positively to the challenges and secure the long-term future of the Borough.

"The COVID-19 pandemic has led to an acceleration of changes to the reasons people visit and use high streets. Data for November 2020 shows that footfall is at 45 percent compared to the same period last year. Before the pandemic, footfall had dropped over 10 per cent in the last 7 years. Internet sales had risen to 21 per cent of all retail sales at the end of 2019 compared to 7 per cent a decade earlier, and during the height of the national lockdown period in May this had jumped to nearly 33 per cent of all retail sales." Source https://www.local.gov.uk/parliament/briefings-and-responses/future-high-street-house-commons-10-december-2020)

- 1.2 Towns centres were already under pressure from competition from online retailing and outof-town shopping centres and Sittingbourne, with its historic core dating back to the twelfth
 century, is learning to adapt. Change in Sittingbourne Town Centre is already underway
 with investment by local businesses in new food and beverage outlets, new small scale
 residential schemes and the introduction of new a new leisure quarter, Bourne Place, which
 has led to new public realm at Sittingbourne railway centre. Surrounding the town centre
 new large residential communities are opening along Eurolink Way and Mill Way increasing
 the number of people in close proximity to the High Street and new recreation and cultural
 facilities Dolphin Sailing Barge Museum and The Mill Skate Park in walking distance from
 the High Street.
- 1.3 New ways of working and shopping are predicted for the future with the emphasis being on adaptations which embrace flexibility and social interaction. There is a need for a proactive plan to transform the place, looking not only to future retail and development, but to other uses and activities, that may draw people, enhance prosperity and improve the look, role and general feel of the town centre.
- 1.4 A recent study undertaken by Historic England about how the COVID-19 pandemic has impacted our social lives includes our access to and engagement with our precious heritage and it has found that 'historic places convey a sense of uniqueness and awe and are strong emotional pillars connecting communities... heritage can also improve personal wellbeing, by helping us understand our past, our individual and communal identity and help us connect with the places where we live'. Managing heritage significance of the high street, so that it becomes a place for people to be proud of and want to visit, the heritage sector has an important role to play in our individual mental wellbeing in the future as well as on the economy of the town centre.

2. Process

- 2.1 In Spring 2020 a visioning workshop was held with Councillors to brainstorm the future for Sittingbourne town centre. Using scenario planning as an aid to discussion, the group identified a broad direction and series of priority themes and actions which become the starting point for the Supplementary Planning Document for the town centre as follows:
 - Greater diversity of use in and around the town centre over time
 - More housing of a well-designed, and affordable type
 - Encouragement of diverse shops and characterful shopfronts
 - A greater emphasis on role of culture, events and creativity, both in uses, but also promotion
 of the town centre.
 - Better links (particularly by walking and cycle) to/from the surrounding neighbourhoods on both sides of railway as well as strengthening of these locations.
 - Better signing and wayfinding for locals, and also visitors
 - Exploring the role of heritage in promoting Sittingbourne town centre's identity, design and visitor experience
 - More street use and temporary activity, especially to bring people back to the town centre after COVID-19 lockdown, but also beyond that
 - Appropriate new developments on gap sites to bring new activity, but also create a stronger sense of street.
 - New employment, workspace and studios, including as positive local option for people who may normally commute five days a week.
 - Greening and planting in key streets and spaces, including performing a SUDS, water management role.
- 2.2 The findings from the workshop contributed to the development of a long-term strategic vision for Sittingbourne that meets the needs and aspirations of a broad range of users and stakeholders and achieve the ambition to shape a place where people want to live, work and spend their leisure time within an active high street.



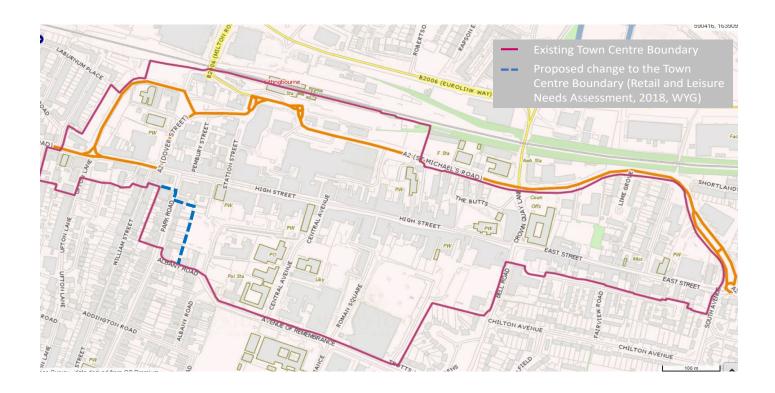
Sittingbourne High Street

3. Aim of the SPD

- 3.1 The Sittingbourne Town Centre Supplementary Planning Document (SPD) will shape and guide regeneration and heritage in the town centre over the next 10-15 years. The focus is to create places that people want to visit and linger, places that encourage transactions and positive interactions throughout the day and night and which therefore contribute to the vitality and viability of Sittingbourne. The SPD will guide regeneration in a way that:
 - respects the heritage and culture of Sittingbourne;
 - introduces a wider range of land uses and activity;
 - enables walking, cycling and inclusive access throughout the area;
 - · strengthens local communities;
 - responds positively to the challenges of climate change;
 - within an integrated landscape strategy, introduces green spaces and trees; and
 - creates opportunities for private and public sector investment.
 - The SPD benefits from a design led approach to regeneration which aims to facilitate dramatic and beneficial change in the appearance and range of facilities of the town centre.

4. Site boundary

4.1 The NPPF identifies that planning policies should define the extent of town centres and the primary shopping area. The only change to the Town Centre Boundary is minor and removes residential terraces on Park Road.

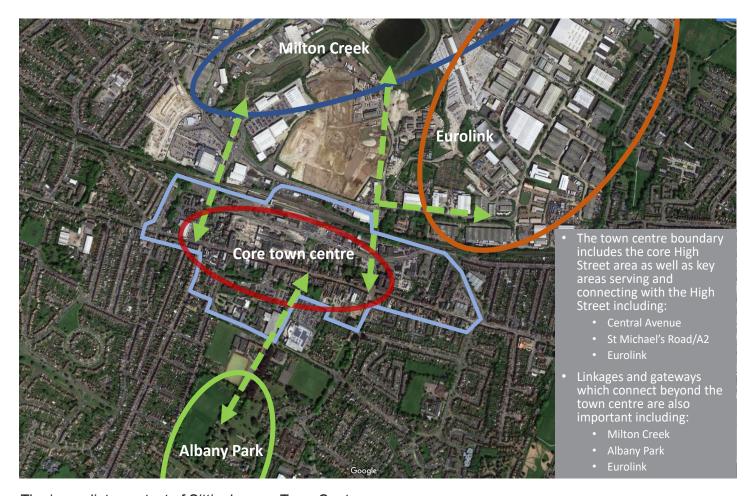


Sittingbourne Town Centre boundary with proposed amendments to be carried forward through the Local Plan Review



Sittingbourne Town Centre boundary for the SPD

- 4.2 It is important to stress the value of linkages and gateways to the areas immediately surrounding the town centre as follow:
 - To the north Milton Creek recreation area including Dolphin Sailing Barge Museum, The Mill Skate Park, Sittingbourne and Kemsley Light Railway, and Milton Country Park as well as Eurolink
 - To the south Borden Grammar School, Albany Park, Sittingbourne Cemetery, Appleyard and Sittingbourne Memorial Hospital.



The immediate context of Sittingbourne Town Centre

- 4.3 Recent development includes foodstores and a drive-in coffee shop directly north of the railway station, a new multi-storey car park (MSCP) on St Michael's Road, the new leisure facilities including cinema and bowling, hotel and restaurants in Bourne Place opposite the railway station and a large residential development on Eurolink Way. A number of smaller scale developments in the High Street itself and in the wider town centre are welcome additions to the place.
- 4.4 The railway station setting and public realm has undergone extensive improvement with new bus stop in close proximity; these assist with providing easy connections to the High Street. The railway line and Eurolink Way form significant barriers for pedestrian and cycle movement north south. The narrow footpaths under the two railway bridges are a particular challenge limiting pedestrian access to the important leisure and work facilities and new residential developments in the north.
- 4.5 The appearance of land behind the High Street in the town centre is generally poor, with unattractive views of commercial premises and service roads, whilst the centre as a whole is characterised by large areas of surface car parking which are poorly maintained in some cases and underused especially after business hours. They represent a poor use of space and also detract from the environment and amenity of the town.

5. Planning context

- 5.1 The National Planning Policy Framework (NPPF para 86) requires planning policies for town centres to take a positive approach to their growth, management and adaptation allowing for flexible mixed-use characterful places.
- 5.2 Swale's adopted local plan, Bearing Fruits, contains a suite of policies and proposals to support and deliver sustainable development. Policy ST 5 The Sittingbourne area strategy sets out the broad objectives for Sittingbourne town centre. This includes the need to ensure the vitality and viability of the town centre by creating and enhancing the range of shops, leisure facilities and public, commercial and voluntary services needed to enable retention of local spending by both the existing and new residents in and around the town centre.
- 5.3 As part of this approach, the Council has already brought greater flexibility to the consideration of uses at the outer edges of the primary shopping area frontages and in the secondary shopping area frontage to take advantage of opportunities that may arise during these times of economic difficult and uncertainty. Policy DM 1 Maintaining and enhancing the vitality and viability of town centres and other areas and Policy DM 2 Proposals for main town centre uses set out the broad strategy for town centre development. The policies and proposals in this SPD provide an amplification of those 'parent' policies, providing more detail of what development is expected to deliver in terms of quality design that respects our heritage assets, supports vitality and viability and maximises opportunities for the Council and the market to respond positively to challenges.
- 5.4 Work has commenced on the Local Plan Review as required by NPPF para33. Given the opportunities that exist within the Sittingbourne town centre area, it is right to identify Sittingbourne town centre as the location for a major programme of regeneration that would see the delivery of approximately 850 additional dwellings in the town centre and fringes with further potential in suburban areas.
- 5.5 The Council declared a climate and ecological emergency in 2019. A primary aim is to encourage active and public travel therefore the pedestrian and cycling environment must be safe and attractive to users. The key relevant features which are relevant to this SPD are:
 - Pursue the Swale Strategic Air Quality Action Plan
 - Spatial and transport planning to make fewer journeys necessary
 - Improve public transport
 - Encourage active transport
 - Develop the infrastructure for electric vehicles
 - Make space for nature

- 5.6 The Sittingbourne Conservation Area Character Appraisal and Management Strategy, 2011, sets out the designated heritage assets and provides guidance for positive change and regeneration in the area. Following completion of its Heritage Asset Review, June 2015, the Council set out the intention to prepare a Heritage Strategy which shall aim to create a unified online database of all the designated heritage assets in the Borough and specifically provide an Action Plan for the preservation and enhancement of Sittingbourne Conservation Area.
- 5.7 The Grimsey Review 2, 2018, contains evidence of how towns are changing and sets out three recommendations and best practice examples:
 - There is a need for all towns to develop plans that are business-like and focused on transforming the place into a complete community hub, while developing a unique selling proposition (USP)
 - The key to success is outstanding, talented and committed leadership.
 - The curating of a place based on its distinct heritage is multidimensional and complex but should feature strongly when developing the 'offer'.

Sittingbourne Conservation Area
Character Appraisal and Management Stratogy March 2011

Heritage

LINGLISH HERITAGE



5.8 Following the impact of COVID-19 on high streets Grimsey's 'Build Back Better' 2020, identified how people are relying more than ever on their local centres and that the recommendation for community hubs is more important than ever. It states that it is much clearer now that places need to be designed for people and not cars with cyclists and pedestrians given priority in an accessible public realm. The key driver is "the '20-minute neighbourhood' concept, where people should be able to access to the services they need in a short walk' and this is how we should rethink our centres.

5.9 Historic England's research (Heritage Counts) on Business Improvement Districts (BID) suggests that Heritage is acknowledged as an important element in place branding, but this is often under-developed and not directly measured in place brand valuation. Heritage and historic buildings and places are an increasingly popular and locally valued and often premium location for creative and other new businesses. The role and contribution that heritage assets make to place branding are under-researched and often implicit but not explicit in place branding strategies - this research therefore represents an important contribution to knowledge and practice in this field. Heritage is used extensively by BIDs to assist with place branding and place making strategies. Where BIDs did engage with heritage, this invariably extended beyond the most obvious heritage assets in their area to include less prominent, intangible heritage. Individual examples of heritage being used by BIDs to assist place branding include offering local heritage tours to recently arrived businesses, developing smartphone applications (apps) that update with thematic heritage trails that include GPS directions, and leading larger, externally funded projects to restore and maintain heritage buildings.

6. Property market

- 6.1 In 2018, consultants WYG Planning carried out the Retail and Leisure Needs Assessment for the Council to assess the needs for additional retail and commercial leisure for the local plan review period and undertake a 'health check' assessments for town centres. The assessment concluded that the 'health' (vitality and viability) of the Borough's town centres is good with vacancy rates largely in line with national trends and a good range of shops and services while Sittingbourne town centre could accommodate up to 1,900 sq. m. of additional convenience floorspace and between 12,300 and 22,600 sq. m. of additional comparison floorspace for the period to 2037/38.
- 6.2 The Local Plan Review Viability Study (draft) 2020 by Aspinall Verdi recommends a "mix and match" approach for residential development depending on the weight the Council wish to give to affordable housing versus other potential future policy asks such as biodiversity net gain, EV charging and others.

7. Land Use

7.1 The High Street has a lively mix of retail, food & beverage (F&B), financial services and health & beauty services alongside a number of religious buildings. Above ground floor there are some retail functions but mostly storage, office and residential uses. The High Street and the Forum Shopping Centre, which lies to the north of the High Street, form the primary shopping area with a large number of retail stores complemented by F&B outlets and financial services. There is a concentration of F&B around the Station Street/ Park Road junctions. Bourne Place comprises leisure facilities including a cinema, bowling centre, hotel and restaurants.



An analysis of the districts of Sittingbourne town centre

- 7.2 Civic and community buildings in the town centre include the Council offices on East Street, Sittingbourne Library, Avenue Theatre and Swallows Leisure Centre off Central Avenue and a Post Office, Police Station and the former community hall Phoenix House, which is no longer in operation, also off Central Avenue. This area therefore forms the core community hub. There are a number of religious buildings with four churches located on the High Street including Sittingbourne Methodist Church and St Michael's Church at the eastern extent, the United Reformed Church at the heart of the High Street, and Sittingbourne Baptist Church in the western extent.
- 7.3 As well as the new multi-storey car park there are a number of surface car parks behind the High Street to the north and south. In addition, car parking is provided at Sittingbourne Railway Station.
- 7.4 St Michael's Road/A2 and Eurolink Link Way are both main traffic throughfares with a mix of non-town centre uses from car sales, car repair centres and open car parks. Sittingbourne's Fire Station is located on St. Michael's Road, the ambulance centre is now vacant having recently relocated.

8. Retail frontages

- 8.1 Analysis of the frontages and ground floor uses of the High Street, West Street and East Street identified the following:
 - Traditional retail is focussed on the High Street between Station Street and Central Avenue and into The Forum.
 - Independent retail is focussed on the eastern end of the High Street, West Street and East Street.
 - There is a concentration of bars and public houses around the Station Street Park Road junctions although there also historic public houses along the length of the High Street.
 - Chain food and beverage are located amongst the traditional retail. Independent food and beverage outlets are concentrated on the High Street between Central Avenue and Bell Road.
 - The is a strong group of financial services on the High Street around Central Avenue.
 - There is a large number of hair and beauty services along the full length of the High Street,
 West Street and East Street.
 - There is an aspiration to retain historic shopfronts as set out in shopfront design guidance.



Analysis of frontage based of type of activity

8.2 In September 2020 the government amended the Use Classes Order that combined uses A1, A2 and A3 to class E with A4 and A5 becoming Sui Generis as a measure to support town centres during the Covid pandemic. This was made permanent from August 2021. This means that unless there are material changes to the shopfront or premises, units can change their use across this spectrum without the need for planning consent. Although the Council can identify a 'Primary Shopping Area' and both primary and secondary frontages, should it wish to do so, it cannot use The Town and Country Planning (General Permitted Development) (England) Order 2015 (legislation.gov.uk) as a mechanism to protect these areas from the loss of retail to other uses covered by E Class. Use Class E allows for shops, financial and professional service office and for cafes and restaurants to move between these uses without the need for planning permission. Any material alterations to the premises would be required to seek planning consent.

8.3 While the occupancy of units is ultimately an issue for the market, if there is an unacceptable dilution of retail uses in the core area, the Council will explore available tools to avoid harm to the vitality and viability of the town centre, noting that its role as a retail destination is one of its primary functions. This will be progressed in tandem with the Local Plan Review and will include consideration as to whether the Council's believes it has a strong case for moving forward with an Article 4 Direction with a view to restricting the permitted development change of uses included within the new Use Classes Order.



Analysis of frontage based on predominant activity and type of retail



Proposed primary frontage and primary shopping area



8.5 Whilst the Council recognises the need for flexibility at this time, it is imperative that ground floor frontages contribute to the vitality and viability of the town centre by being well designed and in keeping with the character of the immediate area. Active frontages contribute to maintaining and enhancing a sense of place and natural surveillance and proposals for development involving alterations or new shop fronts must accord with Policy DM 15 New Shopfronts, signs and advertisements, even where a change of use is being sought.

9. Heritage

9.1 The High Street as we know it today dates back to the early 12th century when pilgrims started to make the journey from London to Canterbury following the death of Thomas Becket in 1170. From such humble beginnings the town grew, enhanced by the fact that it lies equidistant between London and Dover, and also Rochester and Canterbury. Sittingbourne was seen as being the ideal overnight stopping place. When the number of pilgrims started to dwindle, it gave way to the coaching trade and the town became a place where horses could be changed in the long journey between London and Dover. Even when faster coaches were introduced later on, Sittingbourne remained as the favourite overnight stopping place.

SUMMARY OF SIGNIFICANCE

The significance and special interest of the Sittingbourne Conservation Area can be summarised as:

- · Roman Watling Street
- Linear High Street following the medieval route
- Important 18th century coaching stop on route between London and Canterbury and the coast, the survival of coaching inns is of particular significance.
- Distinctive long and narrow burgage plots with some earlier buildings surviving – many behind later façades
- Predominance of 18th and early 19th century development remains providing a largely cohesive townscape
- 14th-15th century St Michael's Church, set within open grassed churchyard, is a local landmark to the east
- 9.2 Successive generations of antiquarians have described the town as being 'a street of inns' and the town's economy grew upon this. It was a prosperous place until the arrival of the railway in 1858 when London could be reached in a matter of hours rather than days. The town's long- enjoyed position as an overnight resting place was no more and as a result the inns lost much of their passing trade. This was when many of the former inns became shops. Beneath the mishmash of later extensions and modern shop fronts lies a wealth of ancient buildings that date back many centuries.



Conservation area and Listed Buildings

9.3 Sittingbourne's historic core is a Conservation Area and includes Listed Buildings. Potential candidates for locally listed buildings are currently under consideration in an appraisal of the Conservation Area. The Conservation Area has been extended to include East Street.



Historic photographs of Sittingbourne High Street



The same locations in 2021

9.4 The documents "Places Strategy" 2019 https://historicengland.org.uk/content/docs/planning/he-places-strategy-2019/ and "Streets for All" 2018 https://historicengland.org.uk/images-books/publications/streets-for-all/heag149-sfa-national/ both by Historic England have been prepared in accordance with the Historic England 'Place making Strategy Brief' (Dec 2017) and 'Place making Strategy Project Design' 2018) and with reference to the 'Wellbeing and the Historic Environment (Post Project Design' 2018) are wealth of useful guidance with examples of good design.

10. Strategic Road Network

- 10.1 Sittingbourne is in close proximity to a number of strategic road connections particularly the M2. The A2 runs through the centre of Sittingbourne providing access to a number of towns and villages within Swale, including Faversham, and beyond to Medway in the west and Canterbury further east. The A2 also provides access in the west to the A249 which runs in a north/south direction providing access to the Isle of Sheppey to the north and Maidstone to the south.
- 10.2 Just over three kilometres (1.8 miles) to the south of Sittingbourne is the M2 motorway which provides a connection to Chatham and Dartford. Maidstone, Canterbury and Chatham are approximately a half an hour drive from Sittingbourne. Employment sites in larger neighbouring towns and cities are accessible whilst Sittingbourne's employment sites, Eurolink for example, are equally accessible from residential areas beyond Sittingbourne. However, these strategic road links mean that people from within Swale can easily access alternative retail areas such as Canterbury.

11. Public Transport

- 11.1 Sittingbourne is well served by railway services which provides direct access to a number of destinations. This includes three services per hour St Pancras International, half hourly services to London Victoria and Sheerness, and hourly services to Faversham. Additional destinations include Ramsgate and Dover Priory. Journey times to London take approximately one hour.
- 11. 2 In addition, there are a number of bus services operating in Sittingbourne including Stagecoach, Arriva and Chalkwell. Bus routes run locally to towns and villages in Swale including Faversham, Teynham, Iwade, Kemsley, Eastchurch and Minster etc. Further destinations outside of the Borough which can be accessed by bus include Canterbury and Maidstone. There are also several school bus services operating around the Borough

12. Pedestrian and Cycle Movement

- 12.1 The High Street has wide pedestrian footpaths with shared surface raised tables which indicate crossing points over the carriageway for pedestrians. There are controlled crossing points at the eastern end of the High Street at the junction with East Street and Crown Quay Lane where levels of vehicular traffic increase and the road widens to allow two-way traffic.
- 12.2 There are many pedestrian connections to the High Street from 'behind' via numerous alleys which provide good access to car parks and other facilities but, to the visitor, are confusing.
- 12.3 Central Avenue has a pleasant pedestrian environment as does the Avenue of Remembrance which also has a well-used controlled crossing point providing access to Albany Park.

- 12.4 There are pedestrian footpaths along St. Michael's Road although the width of the road and the level of traffic makes it difficult for pedestrians to navigate alongside limited controlled crossing points and islands. The pedestrian environment along St. Michael's Road is unattractive, uninviting and, due to heavy traffic, feels unsafe. There is a single controlled crossing of Eurolink Way which makes it difficult to cross.
- 12.5 There are no dedicated cycle routes within the town centre although there are routes close by. There is a relatively good provision of cycle parking.

13. Parking

13.1 According to SBC's website (2020), there are thirteen car parks in Sittingbourne providing space for approximately 1,077 cars plus disabled bays. The largest of the car parks is the new multi-storey car park (MSCP), which has a capacity of 308 spaces, followed by the Forum Shopping Centre with 86 spaces. Swale House, which has a total capacity of 72 spaces, is only available for public use on weekends and bank holidays. Seven of these car parks are short stay only with a maximum stay of four hours. Two of the car parks (Grafton Road and Shortlands Road) are free, the MSCP is pay on foot whilst the remainder are pay and display which are free after 18:00 until 08:00 the following day. Thirteen of the car parks are managed by the Council. There is currently ample supply of parking spaces in the town and although there is likely to be a reduction in overall number of parking spaces as a result of future development proposals this will be assessed as part of the development study.

14. Legibility

- 14.1 Legibility is important in assisting people with a mental map of the town centre so that they can find their way around easily and remember where the places they want to visit are located. It contributes to the image and perception of the town centre. Legibility is usually defined in terms of gateways and approaches, landmarks and views and involves the interaction of building form, streetscape and open space. The High Street is linear and remains largely unchanged as a west-east route through Sittingbourne.
- 14.2 Sittingbourne has various levels of legibility based on its variation in architecture, street patterns and clear approaches. Legibility is better along the High Street to both West Street and East Street due its simple linear form. Legibility between the railway station and the high street was very poor however the new Bourne Place scheme has been designed to assist with imparting an image to the entry to the town and providing a new plaza and pedestrian route from the station. The last connection from Bourne Place to the High Street still needs improvement as the public toilets block a clear visual and physical route between the two. Connections to beyond the town centre also need assistance with legibility.
- 14.3 Gateways and approaches into Sittingbourne define entrances into the Town Centre and points of arrival. They also influence first impressions of the Town. Sittingbourne has a number of landmarks and features that stand out which help to improve legibility. Landmark buildings and features have a significant historical, architectural, or cultural meaning:

- The former Court House at the junction of High Street and Park Road, currently in use as a public house.
- The United Reformed Church at the heart of the High Street which its church spire which extends above the roofline of the High Street;
- St. Michael's Church at the eastern end of the High Street which is set back from the road with green space and dates back to the 14th and 15th centuries;
- The former Odeon Cinema building from 1937 with its decorated art deco façade fronting on to the High Street; and
- Statue of 'The Bargeman' is in clear view when travelling to the High Street from the south along Central Avenue.
- 14.4 There are several important views that help convey the character and sense of place of Sittingbourne. Views along the High Street are channelled and often framed by the continuous built form. The spire of the United Reformed Church forms a principal view in the west against the two and three-storey buildings along the High Street. There is a 'rise and fall' along the High Street as land slopes upwards along West Street towards the approximate high point at the junction of High Street and Central Avenue. The land slopes downwards towards the east of the High Street.
- 14.5 Other key views along the High Street include that towards St. Michael's Church, although this is not as prominent as that towards the United Reformed Church due to the lower land at the east of the High Street. There are shorter views from the High Street along the narrow alleys which relate to the origins of the town and contribute to the significance of the Conservation Area.

15. Public Realm

- 15. 1 Public realm is defined as areas available for public use including; streets, pavements, parking areas, squares, parks and gardens. The elements that form the public realm are surfacing materials, street furniture, signs, lighting, public art and soft landscape. A successful public realm enables people to move easily through an area as well as attracting people to an area. There is evidence that a high-quality well-maintained environment, with attractive street furniture and plants which contribute to biodiversity, is effective in attracting people and increasing 'dwell time'. The quality of Sittingbourne town centre's public realm however is variable.
- 15.2 The High Street is a one-way street, allowing vehicles to travel eastbound, with wide pedestrian footways. The pavement of the High Street is of an attractive warm brick which provides a link with the history of Sittingbourne as a brick maker and complements the buildings in the Conservation Area. However, over time poor repairs have compromised the paving in places which therefore need attention. Some street furniture can appear cluttered and block pedestrian routes and requires rationalising as well as sprucing up. The plethora of different signs also require review but with a new wayfinding strategy featuring maps on panel signs at Bourne Place a similar approach will be rolled out in the rest of the town centre.



High Street public realm and boundary to St Michael's Church in need of repair


- 15.3 West Street and East Street mostly have narrow pavements limited by road carriageway however a review of the public realm would benefit the spaces.
- 15.4 Tree planting along Central Avenue and Avenue of Remembrance enhances the public realm but otherwise these main pedestrian routes are basic in terms of materials with some damage to memorials also requiring attention.
- 15.5 The Avenue of Remembrance is a lasting visual 'Living Memorial' to those who gave their lives in World War One, later extended to include World War Two. A number of memorials and plaques are damaged or missing, some trees are damaged therefore tree condition needs to be fully assessed and paving is also in a poor condition.
- 15.6 St Michael's Road and Eurolink Way are both dominated by the highway with a particularly poor pedestrian environment although significant improvements have been made around the railway station with high quality paving and street furniture which are also reflected in Bourne Place.
- 15.7 Green space with seating within the Town Centre is limited to the churchyard at St.

 Michael's Church which suffers from anti-social behaviour. The public space outside

 Swale House is not well used and has limited provision. Both spaces would benefit from improvement.

 Page 61

15.8 In 2015, KCC commissioned landscape architects Illman Young to undertake a study of the High Street to ensure that it is more resilient to climatic change. Proposals for street tree planting and storm water planters to assist with flood protection which is a particular concern on Crown Quay Lane. The proposals were technically feasible as the underground utilities were taken into account, the water storage capacity of the proposals was calculated and the scheme was fully costed.



16. Public Art

16.1 At the heart of the High Street, opposite Central Avenue, is 'The Bargeman' statue. The statue is a bronze sculpture of a man at a helm of a ship. The statue is modest, slightly elevated on a low platform and matches the scale of a person. With the exception of this statue, public art within Sittingbourne Town Centre is extremely limited.

17. Sittingbourne Town Centre Vision

17.1 Building on its enviable setting between coast and Downs, its rich heritage, positive economy and easy access, the vision is for the historic town centre of Sittingbourne to become the thriving community, leisure and economic heart of the Borough.



SittingbourneTown
Centre Vision
Page 62

- 17.2 It will be a place where local people, businesses and visitors will want to be with a greater choice of things to see and do for all tastes and ages during the day and the evening. In support of the new the new leisure quarter the town centre will provide an excellent range of community, cultural, leisure, retail, office and mixed-use development and town centre living.
- 17.3 Building on its role as a convenient and competitive retail and leisure destination, the vision is to increase high street footfall by achieving a balance within the town centre between delivering retail, leisure, cultural and commercial space needed to support sustainable economic growth and delivering new homes that enhance role of the town centre as a vibrant neighbourhood.
- 17.4 The town centre will be promoted as a place for enterprise with a rich mix of businesses which thrive in reality and online providing people with jobs and purpose. Open for business, the town centre will support new office space in response to working locally and smart home-working, will expand the leisure business offer and will create a platform for entrepreneurship and creative industries.
- 17.5 It will be a safer and cleaner place where new public realm and buildings will be of a high-quality design to create a high-quality environment. New green spaces will support the expansion of the town centre for residential and leisure.
- 17.6 The town centre will be easy to access by foot, bicycle, bus and train as well easy to park ensuring its convenience particularly to access the highs street's convenient retail and leisure facilities. The town centre will also connect well to wider leisure facilities such as Milton Creek and Albany Park as well as new residential districts especially from the railway station.
- 17.7 Any proposals for the town centre will respond to Swale Borough Council's Climate and Ecological Emergency Action Plan. Particular responses will include sustainable construction, 'greening' and extending biodiversity into the town centre and strategies to address the challenges of East Street Air Quality Management Area (AQMA).

18. Objectives

18.1 a) Objectives for Retail

18.2 Sittingbourne is not likely to be able to compete with nearby retail centres strong in comparison shopping such as Bluewater, Chatham, Hempstead Valley and Canterbury. Similarly, Sittingbourne is not comparable to specialist experience retail that is available in Faversham, Whitstable and Canterbury where people tend to visit for the physical environment and to browse for unusual wares.

- 18.3 Sittingbourne's strength in retail lies in the wide range of budget and convenience shopping with readily available everyday essential goods including food, household, diy, toys, books, garden, pets, health, party goods, appliance, homeware and workaday clothes and accessories as well as the service sector such as financial institutions and the beauty sector. In support of this is a long list of different eateries and a strong service sector particularly hair, nail and beauty salons. Coupled with this the high street has a wide range of access points for pedestrians, cyclists, public transport users and private cars on a very accessible high street. Shoppers can find every essential they may need quickly and efficiently.
- 18.4 However, there is room for improvement in retail, F&B leisure and accessibility. Vacant units of a range of sizes provide an opportunity to further attract retailers that provide budget convenience shopping in tech and sports for example. There is also scope for a wider range of F&B outlets. In the medium-term however property owners are encouraged to combine forces and provide a programme of pop-up shops and F&B to attract younger people to the high street.
- 18.5 New office and residential developments in the town centre will support this focus on budget, convenience and essential shopping as well as the pop-up shops/F&B by increasing daily footfall.
- 18.6 To attract people to stay longer in Sittingbourne the leisure and F&B sector must be an important strand.
- 18.7 Sittingbourne has its own unique historic qualities. The historic core- the High Street dates back to the twelfth century, still exists largely in its original form and layout and is lined with significant Listed Buildings. Retention and reinstatement of historic shopfronts support the focus on heritage as a driver to attract people to the town centre.



Sittingbourne High Street's F&B and night-time economy

19. b) Objectives for Culture, F&B and Leisure

- 19.1 Sittingbourne town centre has gained a new cinema and bowling alley in Bourne Place supported by new restaurants. Sittingbourne already has a wide F&B offer and the addition of chains will extend the offer further.
- 19.2 Analysis of trends in the food & beverage (F&B) and leisure markets shows that these are evolving and moving away from traditional operator models to innovative new models which attract Millennials such as food-pop ups, escape rooms and virtual reality (VR) gaming which could also start in pop-up shops.
- 19.3 These provide the greatest opportunity to increase footfall into the town centre. A number of these concepts can operate from existing premises which provide flexible space in terms of size and lease terms.
- 19.4 Sittingbourne's adult night-time economy is located at the High Street/West Street junction and clarity of the physical links between this area and Bourne Place will assist with extending the hours of use. Outdoor seating in both areas will contribute to a lively street scene.
- 19.5 Sittingbourne has cultural facilities within the town centre including the Avenue Theatre on Central Avenue, the heritage centre within the Forum, a local museum on East Street and the cultural centre No.34 The High Street. Further investigation into future opportunities for cultural facilities is required building on existing town centre facilities and the new Dolphin Barge Museum on the Creek.
 Page 65

20. c) Objectives for Public Space, Physical Environment and Heritage

- 20.1 Building on the Sittingbourne Conservation Area Character Appraisal and Management Strategy, the main objective is to embrace the value heritage can add to the High Street with a focus on improving the physical condition of the heritage assets as follows:
 - Breathe new life into old places that are rich in heritage and full of promise, unlocking their
 potential and making them more attractive to residents, businesses, tourists and investors,
 - Unleash the power of the historic environment to create economic growth and improve quality of life,
 - Historic buildings that have deteriorated through decades of neglect will be restored and put back into use; conservation areas improved to kick-start regeneration and renewal; and unsung places will be recognised and celebrated for their unique character and heritage, helping instil a sense of local pride, and
 - Give clarity to desirable signage in the Conservation Area and on Listed Buildings specifically.
- 20.2 Repair to the public realm of the High Street is imminent. There are two key moves which will support public realm of the revitalised High Street:
 - Clarity of the alleys and lanes leading off the High Street through their physical improvement, wayfinding mapping and economic strategy for employment use, and
 - Green infrastructure can link existing and new biodiversity opportunities along the High Street and within the town centre as a whole.
- 20.3 The walking and cycling environment will be largely improved through these key moves. In addition, the pedestrian connections between the car parks and the High Street will be also improved with a safer and cleaner environment.



An attractive Listed Building on the high street

21. d) Objectives for the Economy including the Creative Economy

- 21.1 The aim is for a town centre that boasts a thriving business community, full of life from early morning when shoppers start their food shopping, through lunchtime when workers from local business come for lunch and their convenience shopping, until dusk when friends gather after work for a bite to eat or go to the cinema.
- 21.2 St Michael's Road and Eurolink Way corridors present the public perception of visitors to Sittingbourne both from the railway station gateway and the as A2 vehicular-through route and from the Eurolink employment area.
- 21.3 Proximity to the railway station as well as the High Street presents an opportunity to introduce traditional office space and flexible office space, mixed with residential and active ground floor uses.
- 21.4 The routes and alleys between St Michael's Road and the High Street will be activated with creative industries. The energy of innovators and entrepreneurs inspires new ways of working and this will be captured collaboratively.
- 21.5 The physical environment of the road will be radically changed to an attractive tree lined avenue with spacious and safe pedestrian and cycle routes to facilitate a pleasant environment within which to move sust [a.67]

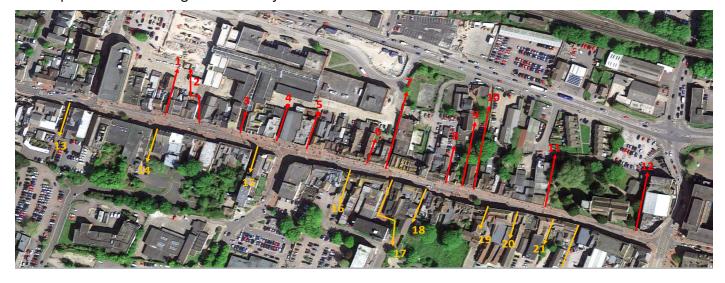
21.6 These corridors also provide the key pedestrian and cycle routes to facilities beyond but accessible from the town centre such a The Mill Skate Park and Dolphin Sailing Barge Museum at Milton Creek, Sittingbourne Retail Park, new residential development along Crown Quay Lane and the employment area of Eurolink therefore such pedestrian and cycle routes along Central Avenue and beyond will be clear, safe and attractive.

22. Alleys

22.1 There are many alleys leading from the High Street, many with historic origins. Some are better known and used that others. Few are actually signposted with where they lead to. There are many different uses along the alley ranging from car parking, retail, offices, homes and community uses such as places of worship. Recent restoration of alley artwork and name signs improves their appearance.

22.2 The objectives include:

- give greater clarity to the different alleys in terms of where they lead and provide a hierarchy for those which lead to the most useful places,
- consider how the use of the buildings lining the alleys can be intensified and particularly encourage uses along the alleys for creative industries,
- · improve the public realm of the alleys, and
- protect the heritage of the alleys.



Alleys leading from Sittingbourne High Street







Examples of some of the alleys leading off the High Street

23. a) Objectives for Community Infrastructure

- 23.1 A number of existing community facilities such as the library, Swallows Leisure Centre, Avenue Theatre, the post office and police station, are clustered around Central Avenue. Phoenix House, housing a number of community groups, is also located on Central Avenue however the facility has been closed by KCC and new venue/s are sought.
- 23.2 Proximity of community facilities with the High Street provides a good synergy to contribute footfall to the high street where people access the range of available facilities. The existing functions are important to the town centre and the aim is to retain the community functions. Land on Central Avenue is underutilised in terms of single storey buildings, car parks, unused land and vacancy. This is an opportunity to create a cohesive and higher density Community Quarter with a mix of existing and new uses community, residential, culture, public space and possibly education in the form of a College of Further Education.
- 23.3 Existing and new community facilities will be located on the ground floor to create active frontages. These will be associated with new public realm particularly a new public square in the heart of the development.
- 23.4 New residential development and/or a College of Further Education will be located on upper floors in the 'mansion block' approach to massing and height. Further work is required to determine the need and viability for a College of Further Education. The benefits of bringing such a facility to Sittingbourne's town centre are obvious both from the perspective of the students as well as the businesses in the town centre. But there are financial challenges to overcome.

- 23.5 A tranche of land in the area is owned by Swale Borough Council and Kent County Council providing opportunities to realise the objectives and in particular to deliver affordable housing. Central Avenue is a key route from the town centre to further key community facilities in the south of Sittingbourne leading to Borden Grammar School, Appleyard, Albany Park, Sittingbourne Cemetery and Memorial Hospital and as such pedestrian and cycle routes along Central Avenue and beyond will be clear, safe and attractive.
- 23.6 Avenue of Remembrance south leading directly to Albany Park will become a pedestrian and cycle priority route with access-only for vehicles to properties and hearses to access the cemetery. This route is already an important route but is currently compromised by parked vehicles. Pedestrianisation will improve the flow of movement from south of the town to the town centre as well as addressing Access for All issues currently posed by parked vehicles and tree roots.

24. b) Objectives for Town Centre Living

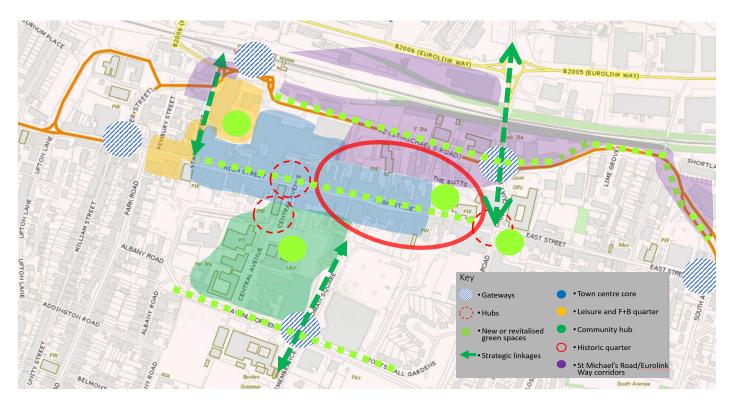
- 24.1 The aim for a lively twenty-four hour town centre will very much be assisted with the provision of town centre living. The objectives for new residential development in Sittingbourne Town Centre are as follows:
 - Affordable housing will be provided throughout the town centre in accordance with the Local Plan.
 - Active frontage at ground floors will contribute to the liveliness and safety of the public realm including for residential-led mixed use development. A range of uses provide an active frontage which can be successfully mixed with residential including retail, leisure, appropriate F&B and community. Where residential is located on the ground floor active frontage will include main entrances and living space such as kitchens facing the public realm. Well-designed entrances also contribute to active frontage.
 - Conversions of buildings to residential will be encouraged where appropriate. Residential on upper floors are encouraged through-out the town centre whilst residential at ground level will be permitted everywhere except the primary retail zone.
 - Space standards will be as set out in the Local Plan.
 - Due to the central location close to excellent railway facilities and the bus stops it is
 expected that car parking standards for residential development can be relaxed in
 accordance with the Parking SPD. In particular, any spaces that are provided will be for car
 clubs cars. In addition, electric vehicle charging facilities will also be provided.



New residential development located on upper floors above retail on Sittingbourne High Street

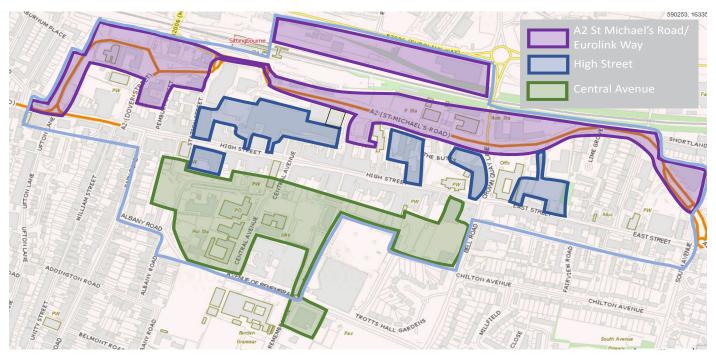
25. Spatial framework

25.1 The spatial framework provides a strategic spatial strategy that allows a consistent approach to deliver change over the long term and is crucial to shaping a successful place. Land uses, gateways, activity hubs and connections are integrated and complementary.



Over-arching spatial strategy

- 25.2 The illustrative framework indicates how the principles could be interpreted for the whole of the town centre. In addition, the specific urban design requirements for each of the key areas of change are set out for the following districts:
 - High Street
 - East Street, Bell Road and Crown Quay Lane
 - Central Avenue and Avenue of Remembrance
 - · St Michael's Road and Bourne Place
 - Eurolink Way



Zones of opportunity

26. Retail, F&B, leisure and social infrastructure policy

- 26.1 Prior to COVID-19 competition from internet sales and out-of-centre retailers had impacted upon the health of Swale's town centres. The number of vacant units prior to lockdown was below the national rate and although COVID-19 is likely to have impacted on this figure Sittingbourne Town Centre appears to have shown a greater degree of resilience than some of its larger neighbours, reflecting the strength of independents and convenience shops in creating a positive future for the town centre. Looking forward the focus will be on improving the experience of the town centre as an attractive place to dwell, shop, see friends and run errands by taking advantage of the increased use of local high streets for a wider range of uses.
- 26.2 The Council seeks to enhance the role of Sittingbourne as a place to visit to carry out a range of activities from convenience and budget shopping, undertaking financial transactions, using beauty and hair services, visiting the post office and library, education, facilities for health, teeth and eyes, eating, drinking and exploring the new leisure particularly at Bourne Place. Sittingbourne will be a competitive town centre not only to visit but also to live and work in accordance with Policy DM 2 Proposals for main town centre uses. These activities are supported by conveniently located rail and bus connections, ample car parks, cycle parking and a good quality pedestrian environment.
- 26.3 Development that promotes Sittingbourne's vitality and viability will be encouraged:
- a) The primary shopping area within the High Street promotes a retail-led mix of town centre uses on the ground floors that support the day-time and evening economy coupled with the sustainable use of upper floors for commercial and residential development. Focus is given to ground floor units to support development that interacts positively with the street scene and encourages footfall;

 Page 73

- b) Beyond the primary shopping area the High Street, West Street and East Street will still be promoted for ground floor retail, leisure, F&B, services as so forth however to pro-actively support the vitality and viability of Sittingbourne town centre ground floor and upper floors will be available for commercial and residential development introducing uses that bring new life to more peripheral parts of the town centre;
- c) In all cases, consideration will be given to the impact of proposed non-retail uses in terms of prominence and dominance within any given frontage, with account taken of individual unit frontage, overall frontage length, and number of existing/extant non-retail uses. Issues of amenity and disturbance will be a material consideration in determining applications for change of use.
- d) Owners of vacant shops will be encouraged to accommodate appropriate meanwhile or pop-up uses and, in larger units, stalls for new local enterprise. The existing Friday street market will be supported and new opportunities for street markets investigated.
- e) Frontages will be attractive and, especially in the Conservation Area, in keeping with the character and heritage of the High Street as set out in Swale Council's SPD for The Design of Shopfronts, Signs and Advertisements, 2011 which will be reviewed in 2022 to include guidance on awnings. Design should celebrate historic character and local identity with high-quality streets and public realm.
- f) Opportunities will be explored for the provision of a place based integrated care systems (ICSs) approach to health care provision located within the town centre. It is important that new provision for GP services are provided within the town centre and several sites are being considered in discussion with landowners and NHS services.



Bourne Place, part of the new connection between the railway station and the High Street

27. Residential policy

- 27.1 Housing in the town centre will contribute toward the overall housing for the Borough. A capacity study of opportunity sites in the town centre has identified that 850 units can be accommodated in Sittingbourne town centre.
- 27.2 The Council will permit at least 850 new homes in the town centre in the period up to 2037/38. This will include housing as part of mixed-use developments. The density to be achieved will be dependent on the character of the area and the other uses within the development or surrounding area.
- 27.3 Housing development will be encouraged to provide amenity space which may be provide on roofs or as balconies. Where space is tight contributions towards new green spaces identified in the town centre will be required.
- 27.4 Affordable housing will be provided as a minimum of 10% in accordance with Policy DM8 of the Adopted Local Plan. This will be reviewed as part of the Local Plan Review process.
- 27.5 Conversion of upper floors of existing buildings to residential use will be encouraged in all parts of the town centre including the High Street. Ideally access will be provided front the front of buildings but where this is not possible alternative access may be considered.
- 27.6 The overall massing and height of residential development will be reduced with the set-back of upper floors such that terraces or balconies can be provided.
- 27.7 Consideration of wind and air movement will be given in design of residential developments especially the taller buildings.
- 27.8 Entrances will be in a prime position, clear, obvious, uncluttered, well-designed and safe.
- 27.9 Size of dwellings will be in accordance with Policy ST 5 to enable sufficient space for living, storage and working in homes with a new focus on work-ready homes.

28. Employment policy

- 28.1 The impact of COVID-19 means that organisations will assess how work can be carried out in the future and whilst many individuals have adapted to new ways of working the greatest impact has been felt in the limitation in direct human contact.
- 28.2 Offices will still be needed to collaborate, build relationships or develop talent so therefore new offices will need to accommodate flexible or agile working with hot-desking either in a single company office or as a drop-in for independent users within a single office. These changes may not only improve how work is done but also lead to savings in rent, capital costs, facilities operations, maintenance, and management. Whilst how this evolves into the future is uncertain, it is possible that a move away from centralised city centre working towards a more dispersed pattern will benefit towns such as Sittingbourne due to excellent links with high-speed rail links to cities in the region.

- 28.3 Office design will undergo transformation and spaces will have to be fun, engaging, social and collaborative. People primarily home working may require access to different technology, facilities, small meetings or just a change of scene with access to food and beverage will use offices more flexibly as a club, a destination, a place to be requiring a different portfolio of space solutions: owned space, standard leases, flexible leases, flex space, co-working space and remote work.
- 28.4 The result is that town centres, high streets and small businesses will benefit from commuters remaining in towns rather than commuting to cities. This presents opportunities for new office space to be located along St Michael's Road or to re-purpose space, such as high street retail, to meet some of this new demand.
- 28.5 The surrounding built environment will be considered as important as the workspace itself with peripheral activities to work that support the office to function; morning coffees, working lunches, after work drinks with friends, industry and social events. Leisure and cultural activities create vibrancy, support local economy, contextualise work and give reasons for physical presence.
- 28.6 The Council will permit development proposals that improve the quality and range of office and business accommodation in a range of unit sizes.
- 28.7 Fast broadband will support new office and business accommodation.

29. Alleys policy

- 29.1 The numerous alleys leading from the High Street to the wider town centre whilst presenting a good opportunity to improve connectivity need to be addressed with regards legibility, safety and quality. The majority are public routes and will remain so. Measures include:
 - Activating the alleys by putting the buildings into greater use with a focus on creative industries, other employment opportunities and to new residential developments,
 - Consider new developments accessed by existing alleys utilising the under-used land behind the high street,
 - Activating the frontage with eyes-on-streets along the alleys,
 - Paving and signage to impart a better sense of the direction between areas behind the high street and the High Street itself via the alleys,
 - Improved lighting to enhance safety,
 - Additional tree planting where there is space.

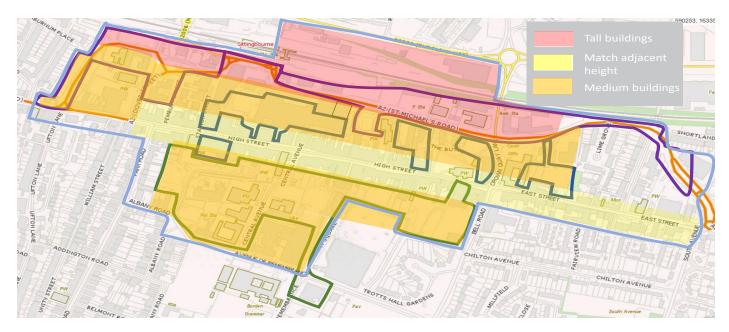
30. Perimeter blocks and active frontage

30.1 Perimeter blocks are typically formed of buildings located around the outer edge of the block facing the public realm with private areas in the centre. A site may form a part of an overall perimeter block, the whole block itself or be large enough to create more than one perimeter block. The way buildings and associated parking areas relate to the street, public routes or spaces (public realm) has an effect upon townscape quality, safety, security and vitality.

- New development will contribute to a perimeter block structure and will front the public realm
 with active frontage and private rears. Where sites are adjacent to private land or inactive
 land use, such as the railway line, these boundaries form part of the private rears.
- Perimeter block sizes will vary and will support the creation of a grid of streets or public realm with a fine urban grain.
- A series of plots may contribute to blocks and the plots will be designed and articulated to prevent the creation of monolithic buildings.
- Free standing pavilion buildings should be avoided unless the design supports the street scene and avoids dead frontage.
- New buildings of all types will be designed with active frontage incorporating doors and windows facing public streets, routes and spaces.
- In key locations as identified on the plans the ground floor will contain retail/commercial/ leisure/residential active uses.
- Buildings will make clear distinctions between public and private areas.
- Blank walls, including blank walls with blank doors such as fire escapes, and unattractive boundary treatments such as close boarded fences will be minimised facing public areas.
- Entrances to buildings will be significant, clear and well distinguished.
- Where required the ground floor of the building will be set-back to accommodate an appropriate footpath width, upper floors may still follow the ownership line.
- · Refer to the section on parking

31. Establish appropriate building heights

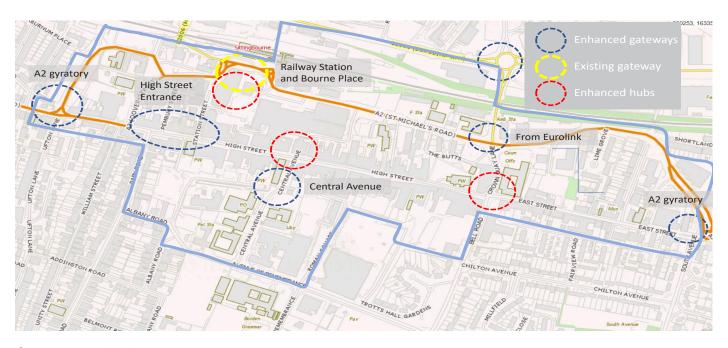
- 31.1 Building heights have a significant impact on how a building integrates with the established townscape and they make a significant contribution to the character of the place.
 - Subject to full justification taller buildings could be accommodated could be accommodated along the north side of St Michael's Road. Possible heights are likely to be above six storeys.
 - Medium height buildings will be accommodated to the north and south of the town centre and around Central Avenue. Appropriate heights are likely to be between four and six storeys.
 - New buildings along the High Street should not exceed the height of the tallest building in its vicinity (excluding church spires). Appropriate heights are likely to be between two and four storeys depending on the specific location and site context.
 - Applications will need to demonstrate how the significance of heritage assets within the town centre will be preserved or enhanced by proposed new building heights. New buildings should not damage the key viewpoints or settings of heritage assets.
 - All applications for tall and medium buildings should comply with the guidance produced by the Design Council and Historic England.
 - Applications will include a 3-D massing and building height study to explain and justify the building heights in the context of the submission site, the existing built form and any other submissions within the town centre within the public arena such as Planning Applications and Swale Rainbow Homes Ltd data.



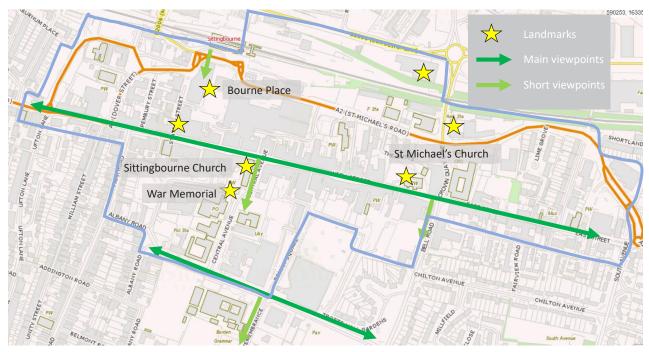
Building heights

32. Gateways, hubs and landmarks

- 32.1 Gateways are located at the main arrival points into the town centre and help people form their first impressions of the town. Hubs are presented as opportunities for gatherings and form lively locations within the town centre.
 - Gateways to the town centre and activity hubs will be marked by appropriately scales buildings, space with well-designed public realm and public art features.
 - Key spaces in the town centre will be the hubs for outdoor public activity in the town and the spaces will be exciting and thought provoking.
 - Gateways coupled with landmarks will be promoted for tall buildings.



Gateways and hubs



Key viewpoints and landmarks

33. Walking and Cycling

- 33.1 Sittingbourne town centre is compact and provides good opportunities to ensure a walkable and cycleable environment within the town centre. In addition, it is important to improve access to the town centre, helping to reduce traffic, reduce pollution and improve air quality, support the local economy and contributing to Sittingbourne being an enjoyable place to visit and spend time in. In the future further review and consultation of closing the High Street to vehicular traffic at different times of the day and evening will be undertaken.
- 33.2 St Michael's Road and Avenue of Remembrance skirt the town centre but do not create barriers to movement due to the well-placed pedestrian crossings including those outside the railway station. Beyond the town centre pedestrian and cycle connections that take account of desire lines to the following need to be improved that provide access to the following:
 - Residential areas surrounding the town centre including dense urban neighbourhoods mainly in terrace form to the south as well as newer developments in the north,
 - To the north-east is Sittingbourne's main employment district Eurolink, to the north-west are retail parks and the Milton Creek visitor destination featuring a skatepark and museum,
 - To the south is Borden Grammar School and Albany Park, one of Sittingbourne's largest recreation grounds and beyond to Sittingbourne Cemetery and Memorial Hospital, and
 - Crossings will be at ground level and allow people to cross quickly and efficiently, preferably in one
 movement and guard rails will be avoided.
 - A particular challenge is the pedestrian and cycle connectivity to the town centre and railway station to and from the north via Crown Quay Lane and Milton Road as the railway line is a barrier to movement. To facilitate better use of the railway station by residents from the new residential developments in the north and by people accessing Eurolink, Ridham and Kemsley for employment Network Rail are planning improvements to pedestrian and cycle movement below the railway line bridges and provision of a pedestrian footbridge over the railway line from the north to better access the railway station. Similarly, to St Michael's Road, Europe Way will be more pedestrian and cycle friendly with new tree-lined, wider provision to encourage people to walk in the north of the railway line.

- New development will facilitate walking and cycling by providing or contributing to a
 permeable network of well-designed routes.
- Streets will provide a pleasant and safe walking and cycling environment through the provision of wide pavements, dedicated on-street cycle lanes or hybrid lanes, active frontages and reduced traffic speeds.
- A clearly legible and dedicated cycle network will be created which links cyclists through the town in the most efficient and safest route possible, with opportunities for cyclists to stop and engage with the town (i.e. cycle hubs and secure stands) at strategic points
- Secure, well-lit, overlooked and easily accessible cycle parking and, where appropriate, changing facilities will be provided across the town centre and as part of new development.
 New residential and office development will provide secure lockable cycle facilities within the development.
- Particular attention will be paid to the alleys leading from the High Street to ensure it is clear where they are leading to and to ensure that they offer a safe and appealing environment for pedestrians.



Movement and parking

34. Public transport

- 34.1 Sittingbourne is well served by rail with connections to especially west east to London, Ramsgate and Dover and north to Sheerness. Routes south, to Maidstone and Ashford for example, are more difficult involving train or even station changes and therefore direct connections are by bus only. People will be encouraged to travel by bus and rail to reduce the number of trips made by car which helps to reduce congestion and pollution.
 - A new bus hub is located close to the railway station with bus services linking within and beyond Sittingbourne.
 - Any changes to the streets and spaces will take the opportunity to improve the quality of bus routes and stops.

- Improvements to the bus hub, as a place to wait safely, warmly and dry, and to bus routes including frequency could be improved. Information regarding bus routes and frequency at the bus hub could be much improved.
- Pedestrian routes to the railway station, bus hub and bus stops will be logical, pleasant and safe.
- Bus stops will be sited to ensure all parts of the town centre and within 200m of a bus stop.
- Bus shelters will be provided as set out in the materials palette
- Developers will make provision for bus services as part of the mitigation for the transport impact of a development.
- The Council will seek to support initiatives which encourage improved integration between modes such as cycle parking near stations, electronic signage for buses and so forth.



The future bus hub and new multi-storey car park

35. Parking and servicing

35.1 Sittingbourne town centre is well served with car parks ranging from short-stay to long-stay, private and council owned and in all parts of the town centre. And is suitable for visitors accessing the town centre.



Electric vehicle charging point for taxis in Central Avenue

35.2 Parking for new development will consider the following:

- Proximity of the town centre to the railway station means that car parking requirements for new development can be reduced to the minimum as long as car clubs are provided.
- The location of private car parking should integrate into the design so that it does not dominate the public realm. Large surface car parks should be avoided and smaller car parks should be concealed from view for example in parking courts shaded with trees.
- Parking areas in perimeter blocks will be concealed by development to avoid dead frontage.
- On-street parking will be integrated into the streetscene in defined bays.
- Open car parks must be shaded by tree cover, ideally a tree planted every three parking bays. Trees will be native.
- Facilities for charging plug-in and other ultra-low emission vehicles.
- Secure bicycle parking will be provided.
- Parking provision should be provided in accordance with the Council's adopted parking standards. Refer to Parking SPD.

36. Public realm

36.1 High quality public realm design creates attractive environments for people to experience as well as good settings for buildings. Significant improvements will be delivered to the quality of public spaces and public realm. The design of streets and spaces will provide visual interest and delight.

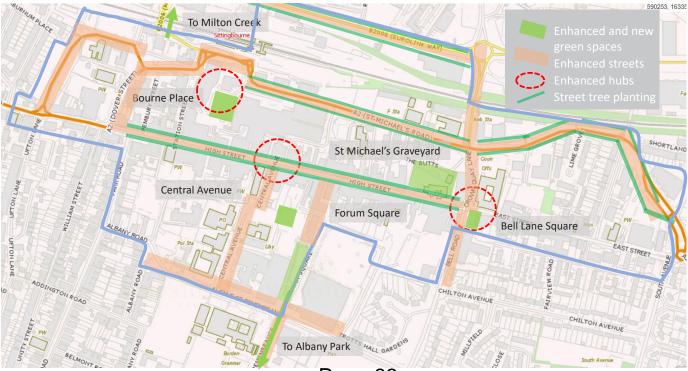
Page 82

40

- Refurbished public spaces will be provided at identified gateways and hubs forming focal points to each area.
- Public spaces will be linked by high quality connections and visual links so that people can
 perceive the network of public spaces, both paved and green, to confidentially find their way
 around.
- Streets and spaces will be well designed to foster a sense of place and to encourage walking and cycling.
- Spaces will have inclusive access to all members of the community. Spaces will take advantage of southerly orientation and aspect to maximise solar gain.
- New street furniture, paving and lighting will be chosen from the palette Appendix x. Lighting will enhance safety and promote local identity through feature and architectural lighting.
- Public art will enhance the cultural offer of the town centre ideally using local artists who
 will be involved at the start of design process in order to embed public art into the scheme.
 Robust public engagement will be carried out. Art will have local relevance and contribute
 to the cultural legacy of the town. Interventions which include green infrastructure are
 encouraged.

36.2 Key locations for public realm improvements include:

- The High Street including biodiverse 'greening' and opportunities with a hub focussed on the junction with Central Avenue.
- St Michael's Road will be remodelled as a tree lined avenue to provide a better environment for pedestrians and cyclists.
- Central Avenue redevelopment area will feature new routes and spaces as part of a comprehensive redevelopment.
- · Avenues of Remembrance
- Alleys see earlier separate section.



Page 83

37. New green space

37.1 Green spaces are a great benefit to our environment. They filter pollutants and dust from the air, provide shade, lower atmospheric temperatures, assist with flood attenuation and provide an opportunity for increasing biodiversity, in other words a place for birds and bees. Green spaces also benefit people as a place to sit or exercise thus by improving physical and mental health, reduce stress and improve health overall. The town centre has few green spaces therefore new tree lined streets and new green spaces will be delivered to provide a place for respite and calm and, in addition, links to existing green spaces will be strengthened.

37.2 Existing green spaces include:

- St Michael's graveyard the council will work with the diocese to remove anti-social behaviour and provide a more accessible and pleasant place to visit.
- Bell Road open space –the council owned space will be improved with addition planting and seating,

38.2 New green spaces will be located as follows:

- As part of the Bourne Place redevelopment area the car park will be replaced with a new green space to improve links between Bourne Place and the High Street and to provide a much needed green space in the heart of the town centre including new tree planting, extensive new planting, seating, and public art as a place to join and celebrate.
- The 2015 study by Illman Young commissioned by KCC which includes designs for stormwater planters and appropriate planting along the length of the high street, terminating in to improvement to the space at the junction of Bell Road and East Street, will be taken forward. These proposals will be further detailed for consultation and implementation.
- As part of the Central Avenue redevelopment area a new open space will be designed as
 part of the series of open spaces which lead people to Albany Park to the south of the town
 centre.
- 38.3 S106 contributions from town centre developments will contribute towards the funding of green space within the town centre. In addition, any new public realm and new green spaces would need appraisal of the implications to the Council's budget.

38. Design quality – architectural standards

- 38.1 Good architectural quality and detailing of new development will make a significant difference to the appearance of Sittingbourne.
 - With regards masterplanning, urban design, architecture and landscape the requirements of Policy CP 4 Requiring good design will be met.
 - New buildings and spaces will be of the highest design quality.
 - Within the Conservation Area buildings will respond directly to the local vernacular.
 - Elsewhere new buildings will be of a high-quality contemporary design reflecting their land use.

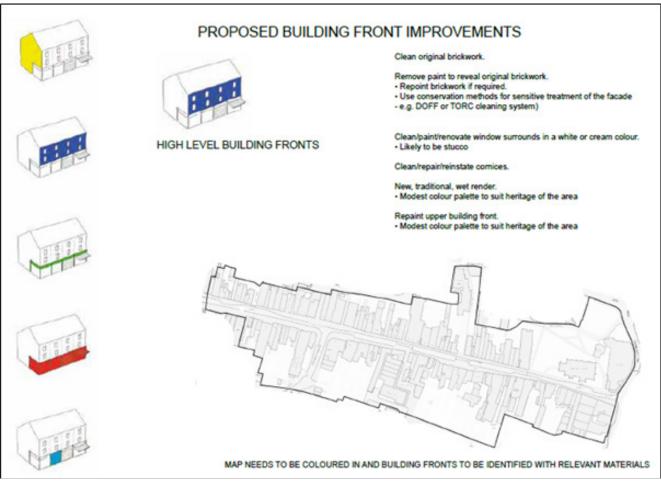
 Page 84

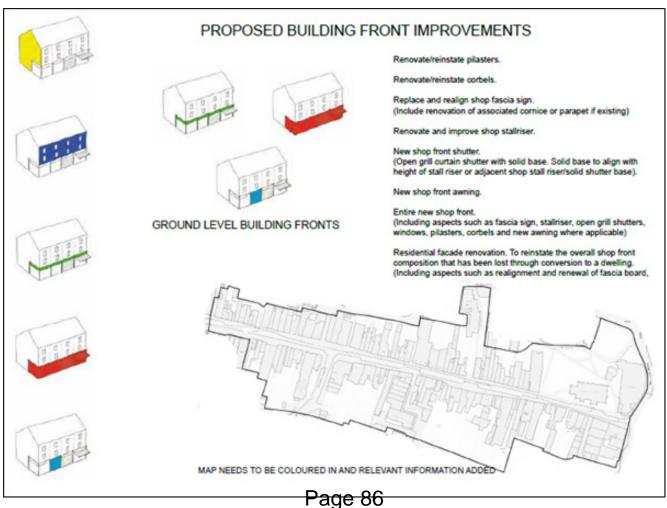
- New development proposals should investigate and record the historic environment, including the archaeology.
- Opportunities to repair and renew the town centre built environment through redevelopment of unsympathetic.
- Shopfront design guidelines are provided for buildings with heritage interest on the High Street, West Street and East Street.

39. Respect heritage

- 39.1 The heritage of Sittingbourne is vitally important to the town's success.
 - Preservation and enhancement of the character and setting of heritage assets will ensure the unique image of the town is celebrated.
 - Close attention will be paid to the form, scale and mass of development to ensure integration between the historic and the modern townscape.
 - The historic pattern of alleys will be retained and celebrated.
 - Sittingbourne's palette of building materials includes: red and yellow stock brick, flint, slate and clay tiles, timber weatherboarding and render and new buildings should reflect this.







40. Innovation

- Support and encourage high speed data hub workspaces
- Embrace digital innovation as an opportunity
- Real-time information displays for buses, car parks and advisory messages regarding congestion on the surrounding road network

41. Sustainability

41.1 Sittingbourne is the primary settlement of Swale with the highest range of shops, services, employment opportunities and public transport links and is therefore one of the most sustainable locations in the borough. This, coupled with the Council's Climate Emergency, requires that new development should be in accordance with Policy DM 19 Sustainable design and construction.

42. Districts

High Street and the Forum

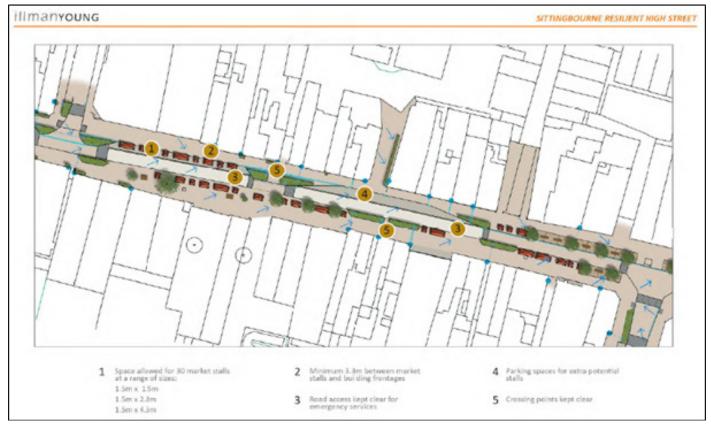
42.1 It has been determined that people are relying more than ever on their local centres and it has been identified that Sittingbourne is specifically benefitting. The main focus of retail in Sittingbourne are the High Street and The Forum which present opportunities to improve the retail offer, diversify the uses especially active uses at ground floor level, maximise residential uses on upper floors and improve the public realm.



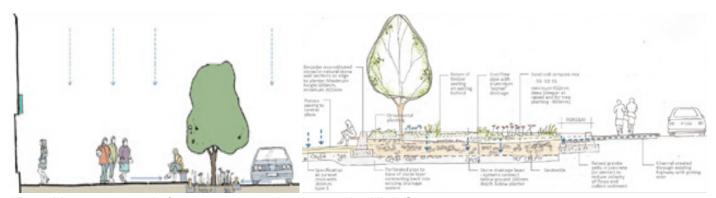
Proposals for the High Street

42.2 Opportunities include:

- a) Physical moves identified in the plan include:
 - A range of opportunities to add both residential uses and additional retail uses above or around The Forum,
 - An opportunity to put Wilko to greater use with residential floors above, and
 - An opportunity to redevelop 23-25 High Street with retail at ground floor and other uses on upper floors and in the rear area.
- b) Where units are empty prime retail space is to be brought back to use by working with landowners to identified long term use and to encourage 'meanwhile' use of empty units to enliven the high street.
- c) Encourage a range of organisations with vested interests in the high street, including retailers, traders, community and voluntary groups, to work to together to create a new and all-encompassing group to facilitate improved partnership working. Despite possible disparate views and interests collaborative working can spawn greater participation in forming ideas to attract people to the high street area, such as the organisation of events and activities, improving shop frontages and upgrade shop signage.
- d) The Conservation Area and Listed Buildings to play an important part in the revitalisation of the town centre; working with landowners to better maintenance of these buildings, improve the overall appearance of the high street while putting unused parts of the buildings to good use to create value and liveliness.
- e) Opportunities to increase the height of some buildings and add upper floors for uses such as residential.
- f) The public realm to be spruced up thorough a programme of works which includes: painting street furniture, removal of street clutter, updating of signage and making good poor repairs to the paving and carriageway.
- g) Ensure strong, attractive and safe connections from the High Street to key activities beyond the High Street with particular focus on connections to public transport and car parks.
- h) Implementation of the greening, tree planting and storm water drainage strategy proposed for the High Street.



Illman Young proposals for greening the High Street



Illman Young proposals for storm water planters on the High Street

43. East Street, Bell Road and Crown Quay Lane

43.1 As a key gateway to the town centre from the north the St Michael's Road junction with Crown Quay Lane, linking the town centre with Eurolink business park, is a particular focus for redevelopment with a number of opportunity sites. The Crown Quay Lane and East Street junction is a focus for a hub of activity centred on Swale House and a new green space.

East Street, Bell Lane and Crown Quay Lane

- 1. St Michael's Road conversion to an avenue.
- 2. New mixed use development.
- 3. New affordable housing development.
- 4. Improved to existing cemetery to create an accessible and safe green space.
- 5. New green public space with trees and storm water planters.





Proposals for East Street, Bell Road and Crown Quay Lane

- 43.2 Opportunities include:
- 43.3 Physical moves identified in the plan include:
 - Conversion of St Michael's Road to a tree lined avenue,
 - Opportunity sites for new mixed-use development,
 - Improvements to the existing cemetery green space, and
 - The creation of a new green public space on Bell Road.

43.4 As part of the conversion of St Michael's Road to a tree lined avenue with an attractive walking and cycling environment, the junction of St Michael's Road with Crown Quay Lane has a significant role to play to ensure good pedestrian connections from the High Street to Eurolink business park, encouraging travel by train/cycle/foot and a good setting for new development at the junction.



St Michael's Road & Crown Quay Lane junction, a key gateway to Sittingbourne from the north

- There will be some flexibility in the choice of uses the landowners consider for the redevelopment of the opportunity sites with active uses at ground level and uses which attract a number of people the main aims.
- A spruce up St Michael's Church cemetery and repair of the boundary coupled with prevention of anti-social behaviour aim to ensure the provision of a relaxing green space in the heart of the town centre.
- As a key part of the implementation of the biodiverse greening, tree planting and storm
 water drainage strategy proposed for the high street the new design for the green space at
 the junction of Bell Road and East Street will be subject to detailed community consultation.

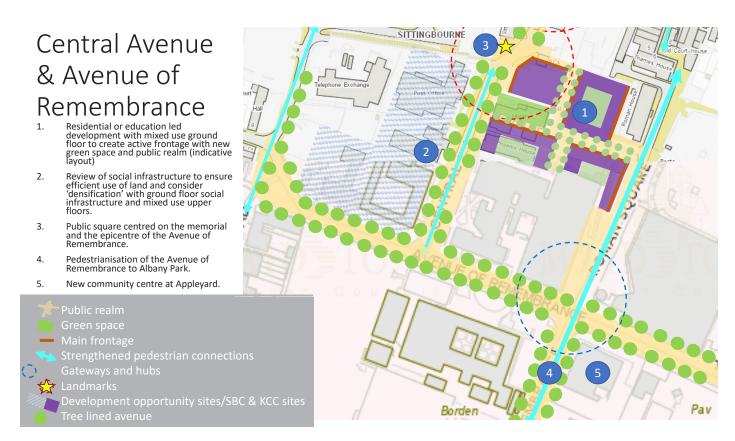


Public open space at the Bell Road East Street junction


- Planting on the High Street, St Michael's Avenue and in the new public spaces will be biodiverse and will provide linkages and corridors for wildlife connecting new with existing green spaces such as St Michael's cemetery.
- SBC land will be used to provide affordable housing and town centre living, enlivening East Street and providing a population within the catchment of the High Street.
- The frontage of the New Century cinema is considered of local historic interest and as such the façade is to be retained in any reuse or redevelopment proposals.

44. Central Avenue and Avenue of Remembrance

44.1 A swathe of land owned by SBC and KCC presents an opportunity for a comprehensive redevelopment to bring liveliness and footfall to the town centre. Public realm improvements in the wider vicinity, a new public square and refurbishment of the memorials associated with the Avenue of Remembrance also provide a new setting for retained social and leisure facilities.



Proposals for Central Avenue and the Avenues of Remembrance



The war memorial on Central Avenue

Public realm options

44.2 Opportunities include:

- 44.3 Physical moves identified in the plan include:
 - New residential and social infrastructure led development with mixed use ground floor to create active frontage, such as community uses, with the setting of a new green space and new public realm ensuring retention of existing access points to the Swallows Leisure Centre,
 - Refurbishment of both the public square centred on the memorial and the Avenues of Remembrance,
 - Pedestrianisation of the route to Albany Park and Sittingbourne Cemetery.
- 44.4 The aspiration is for the Avenues of Remembrance to educate local, national and international visitors about the history of our community. The Council is looking for new and innovative ways to display the memorials and share the stories. In addition, the public realm requires an overhaul to remove trip hazards and provide visitors with an attractive place within which to explore the memorials and sit to contemplate. The well-used north/south route linking the town centre with homes in the south will benefit from pedestrianisation and limited vehicle access (to occupiers and hearses for example) allowing cyclists and pedestrians safe access to Borden Grammar School, Albany Park and beyond.



Extent of the war memorials on the Avenue of Remembrance and Central Avenue (copyright S Palmer and R Emmett)

Current image of the Avenue on Remembrance leading to Albany Park and Sittingbourne Cemetery



Indicative image of the pedestrianisation of the Avenue of Remembrance

- a) Central Avenue presents an opportunity to create a cohesive and higher density Community Quarter with a mix of existing and new uses community, health, residential, culture, public space and possibly education, through Further Education provision.
- b) The extent of available land on Central Avenue allows for 'mansion block' approach to building massing and height arranged around a new central green open space and pedestrianised spaces in a highly integrated neighbourhood.
- c) New residential development will be located on upper floors contributing to evening liveliness.
- d) Existing and new community/social infrastructure facilities will be located on the ground floor to create active frontages. These will be specifically associated with the new public realm particularly a new public square in the heart of the development.
- e) Further work is required to determine the need and viability for a substantive Further Education provision in the town. The benefits of bringing such a facility to Sittingbourne's town centre are obvious both from the perspective of the students as well as the businesses in the town centre. But there is a need for a financially sustainable business case, set against uncertainty, in respect of future Further Education funding
- f) With the demise of Phoenix House local community and volunteer groups require new premises with many opportunities presented by under-utilised buildings to the west of Central Avenue or The Appleyard or within new development identified above.
- g) A review of social infrastructure in the area, to the west side of Central Avenue particularly, would ensure efficient use of buildings and land. This presents the opportunity to consider 'densification' within the buildings providing social infrastructure on the ground floor and mixed use on the upper floors.
- h) Roman Square is 'tired' and in need of refurbishment. There is an opportunity to reconfigure the development or start again and replace the property velopment with something more up-to-date and relevant for use today.



Avenue of Remembrance

45. St Michael's Road and Bourne Place

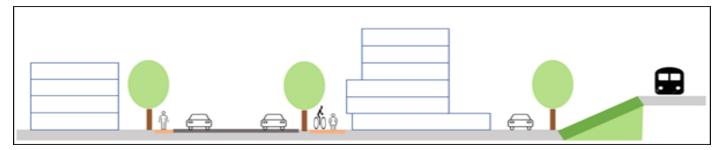
45.1 By converting St Michael's Road into a safe and attractive tree-lined avenue a new setting is presented for a wide range of opportunity sites along the road. Building on improvements to Sittingbourne Railway station and development of the new Bourne Place leisure facilities there are opportunities to further improve The Forum, the bus hub and the route between Bourne Place and the High Street.



Proposals for St. Michael's Road and Bourne Practe 96

45.2 Opportunities include:

- Physical moves identified in the plan include:
- a) Improvement to the public realm of St Michael's Road to form an avenue,
- b) New green public space to provide a setting to Bourne Place and The Forum, to provide a place for rest and relaxation within the town centre and to provide an attractive route between the railway station and the High Street,
- c) New residential development, maybe incorporating the Sittingbourne Hub to activate the ground floor, to provide a focus to the green space,
- d) New mixed use and residential developments lining St Michael's Road, and
- e) Improvements to the Bus Hub to ensure a safe, well shaded space to wait for buses.
- St Michael's Road conversion to an avenue would include provision of cycle facilities, improvement to the pedestrian surface and planting of street trees.



Indicative cross-section of St. Michael's Road on conversion to a tree-lined avenue



The poor condition of St Michael's Road



Indicative image of street trees forming an avenue on St. Michael's Road

Currently sites lining St Michael's Road are underutilised low-rise buildings or unbuilt sites
highlighting the opportunities for new mixed-use developments of taller buildings, with active
frontage, rear parking with the new avenue as a setting leading to an increase in people
wanting access to the facilities on the High Street.

- The view from Bourne Place towards the High Street is of a jumble of the rears of the high street buildings, service years and car parking. A new residential development with active frontage at ground level, such as the Sittingbourne Hub, will contribute to natural surveillance of the area as well as providing a screen to the rear of the buildings on the high street.
- The lack of a place in the town centre to sit and relax will be addressed with a new green space which also provide a setting for Bourne Place, The Forum and the new residential development as well as an attractive route from the railway station and the High Street.
- Berry Street is the prime route connecting the High Street with Bourne Place. A new map sign is located at the junction of Berry Street with the High Street giving directions to Bourne Place and the railway station but the route initially leads to a blank wall. Public art is one approach to facilitating identification of the route as having importance and a range of design approaches include linear art along the length of the route, textured surfaces on the walls of the route, lighting effects along the route or panels which cast light and shade along the route.



View of the rear of the High Street from Bourne Place



Opportunities for public art to enliven the route between Bourne Place and the High Street

46. Eurolink Way

46.1 Significant new residential development has been realised in the area between the Creek and Eurolink Way while Eurolink Way itself and the land between the road and the railway line to not currently match up to the ambition of the new development.

Eurolink Way

- 1. Eurolink Way conversion to an avenue.
- 2. New mixed use developments.
- New pedestrian connection to the railway station.



Proposals for Eurolink Way

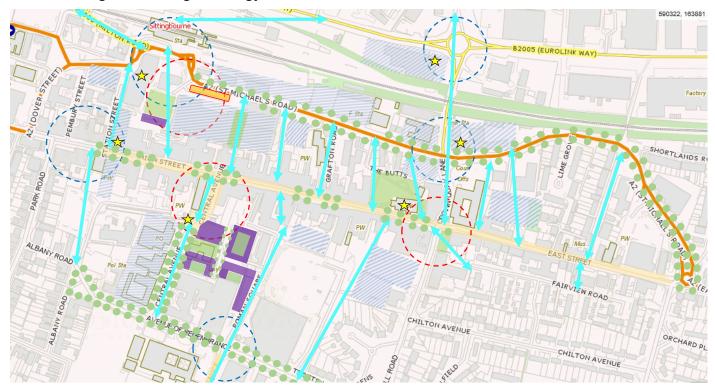
46.1 Opportunities include:

- a) Physical moves identified in the plan include:
 - Eurolink Way conversion to an avenue,
 - New mixed-use developments to complete the new residential development on the north side of Eurolink Way, and
 - A new pedestrian connection to the railway station.
- b) Eurolink Way's conversion to an avenue would include provision of a cycle lane, safer pedestrian crossings and planting of street trees.
- c) New development adjacent to the railway line presents an opportunity for a building of significant height.
- d) Despite the challenges of achieving a new crossing and access to Sittingbourne railway station from the north significant new development in the north recently built, currently in the pipeline and new development likely along the Creek means it is the right time to commence negotiations.

47. Delivery

A guide to future growth

- 47.1 This document puts in place a vision for the town for the next ten or more years and just as importantly, how it aims to achieve these goals. Whilst this SPD has been drafted in accordance with the Adopted Local Plan, it is considered that it will also contribute towards the Local Plan Review drafting and combined with new policies within that Review Plan will provide an opportunity to encourage new development and improvement which embraces the climate change and ecological emergency, promote new living for all the community through revised affordable housing policy and to ensure the vitality and viability of the Town centre is maintained or enhanced.
- 47.2 The SPD itself is intended to be a strategic guide to the future delivery of growth and regeneration in Sittingbourne Town Centre. It is acknowledged that circumstances will change over time which will necessitate a flexible approach. Its purpose is to galvanise action in pursuit of the stated vision. Specifically it will:
 - Guide planning policy so that development accords with the vision and principles set out in this document,
 - Act as an investment framework and to coordinate resources in support of identified projects and interventions that can be made by the Council and other public and private organisations,
 - Be followed by a detailed review of the heritage of Sittingbourne centre with regards the High Street Conservation Area, Listed Buildings and building of local heritage interest leading to a heritage strategy for the town centre.



Sittingbourne Town centre proposed plan

- 47.3 The majority of the sites identified within the SPD are in private ownership. The Council will continue to work with private developers, landowners and leaseholders to provide confidence, clarity and assistance to bring about developments that contribute towards our vision and objectives for the town centre. Projects involving private land and investment:
 - St Michael's Road redevelopment as a mixed-use corridor with more active frontages at
 ground floor coupled with pedestrian and cycle routes and tree lined avenue will provide an
 opportunity to regenerate the area significantly and improve the image of Sittingbourne. the
 council already has an ongoing dialogue with the owners of the site to discuss the various
 routes and mechanisms for delivery. This will lead to a robust delivery plan.
 - Consider the market for cultural/visitor/sound facilities and identify a shortlist of potential
 options based on gap analysis. Consult prospective partners who will be interested in
 investing in such a facility to determine requirements.
 - Eurolink Way site as a mixed-use development coupled with pedestrian and cycle routes and tree lined avenue to form a gateway to the town centre spanning Eurolink area of employment with the railway station and the High Street.
 - Smaller scale projects along and immediately behind the High Street predominantly residential in nature.
- 47.4 There is also some land in Council ownership and Kent County Council (KCC) ownership. These are locations where the council has the ability to exert control and can underpin growth and regeneration in the town centre including:
 - Cockleshell Walk car park, Fountain Street and East Street bus depot are all earmarked for affordable housing delivered by Swale Rainbow Homes Ltd,
 - The community hub around Central Avenue where the strategy is to build on its current role
 as a focus for community uses, encourage a more intense use of land currently used as car
 parking or single story buildings ensuring reprovision of existing uses and adding residential
 and possibly education uses with shared use of the library.
 - Introduce biodiverse green infrastructure to the High Street with trees and storm water planters along its length terminating in a new attractive green space at the junction of Bell Road and East Street.
 - Improve the facilities at the new bus stops to provide a more attractive bus hub with live information and good weather protection.
 - · Highways and public realm are owned and managed by KCC.

48. Funding

48.1 Project delivery will be secured using a combination of public and private investment along with alternative sources of funds.

49. Community Infrastructure Levy and Section 106

49.1 New residential and employment development in the town centre will be liable to make a S106/CIL contribution that can then be used to fund infrastructure. (Community Infrastructure Levy is a potential tool for local authorities to help deliver infrastructure to support the development of an area and currently the Council does not employ this measure but that may change in the future).

50. Grants

- 50.1 There are a number of national and international funding sources that exist which the Council could bid for directly or support the community, private developers or landowners to bid for. Examples include the High Street Fund, the Levelling-up Fund, Heritage Lottery Fund and Homes England funding.
- 50.2 The Council will engage with Government, its agencies and the South East Local Enterprise Partnership to monitor the availability of funding for interventions in the town centre that fit with the vision set out in this document and where appropriate bid for this. The Council will also welcome the contributions that can be made by the High Streets Task Force and similar, helping inform the approaches taken to delivery and building a profile for the town and improvements and investment achieved

51. Central Government funds for movement

- 51.1 National Bus Strategy: Bus back better launched in 2020, this national strategy sets out the vision and opportunity to deliver better bus services.
- 51.2 Local Bus Service Improvement Plan by October 2021 KCC must submit a plan setting out how they will use their powers to improve services. Delivery of Enhanced Partnerships expected by April 2022
- 51.3 Bus services: grants and funding a grant paid to operators of eligible bus services and community transport organisations.

52. Other

52.1 Along with the various delivery mechanisms and funding sources identified above other delivery mechanisms are likely to be pursued as the opportunities arise. For example, in the future the Council may wish to consider utilising its Compulsory Purchase Powers or entering into formal partnerships with developers to deliver development.

53. A Funding and Delivery Programme

- 53.1 The plan has identified a range of interventions that can be delivered over the next decade or so. However, it is our ambition to bring forward projects as soon as possible and we have already started to put funding into place to deliver elements. The programme for delivery can be seen in the tables below. These summarise delivery into:
 - Short Term Delivery (S) 1 to 2 years
 - Medium Term Delivery (M) 3 to 5 years
 - Long Term and Transitional Projects (L)
- 53.2 Each of the tables below set out ambitions for delivery. However, the programme will evolve over time and be influenced by funding availability and opportunities. It will be the council's role to keep this up to date and communicate progress.
- 53.3 In terms of funding the Council is already committing a proportion of capital to support town centre regeneration.. There is also a further loan facility Swale Rainbow Homes Ltd–aimed at unlocking sites for affordable housing.
- 53.4 As funding opportunities become available the council will make bids to deliver its programme.

Item	Project	Description and actions	Service Area	Timescale (S/M/L term)	Comments/dependencies				
1. PUBLIC REALM									
1.1	Sittingbourne High Street public realm	Paving repairs Painting of street furniture	Neighbourhoods and Regeneration	S	Work with KCC				
1.2	Wayfinding	Update of finger signs. New mapping	Neighbourhoods and Regeneration	S	Surveyed, analysed and commissioned				
1.3	Tree and shrub planting in Sittingbourne High Street and St Michael's Road	STC tree and shrub planting associated with storm water drainage and biodiversity improvements based on KCC 2015 study. St Michael's Road tree planting associated with pedestrian and cycle improvements. Consultant to draw up construction drawings, spec and tender	Neighbourhoods and Regeneration	S-L	Consult with the community Create a 'shovel ready' project in readiness for seeking funding				
1.4	Avenues of Remembrance	Consultancy study to determine the design	Regeneration and Economic Development	М	Terms of Agreement for the group have been established				
1.5	Parking strategy	Review and update previous strategy	Neighbourhoods and Regeneration	М	Update and reprovision				
1.6	Bus Hub	Consultancy study to determine the future strategy and design	Regeneration and Economic Development	L					

2. COMMUNITY

2. CON	MUNITY				
2.1	Create a strong and proactive Community and Business Group	Retailers, traders and the voluntary community	Regeneration and Economic Development	S	How can SBC assist with the process. Improve/ diversify the Sittingbourne Market offer. Link to events
2.2	Events	Animation of Bourne Place and the High Street public space	Regeneration and Economic Development	S	
2.3	Community/ stakeholder engagement	Develop a communications plan and stakeholder mapping	Housing and Community	S	Promote support by the local community of Sittingbourne High Street. To bring people with us once vision/ plans are agreed
2.4	Creative industries symposium	One day event to understand what creative individuals and businesses aspire to and how SBC can help deliver.	Regeneration and Economic Development	M	Facilitated Members led workshop. Build on Ideas Test Creative Network Programme. Attendees list of creatives, vendors of Swale markets, tech industries
3. DEV	ELOPMENT SITES				
3.1	34 High Street	Identify and implement a meanwhile use whilst purchasing	Regeneration and Economic Development	M	
3.2	The Forum Praxis	Work with retailers, owners, developers to bring forward sites	Regeneration and Economic Development	L	
3.3	The Bell Centre	Work with retailers, owners, developers to bring forward sites	Planning and Commissioning, Environment and Leisure	M	
3.4	The Ambulance site	Work with retailers, owners, developers to bring forward sites	Regeneration and Economic Development	L	
3.5	Cockleshell Walk	Assess affordable housing	Housing and Community	М	Swale Rainbow Local Housing Company with Counties and Capital a the Development Partner
3.6	Fountain Street island	Affordable Housing - agree sale of sites	Housing and Community	М	Swale Rainbow Local Housing Company with Counties and Capital a the Development Partner
3.7	East Street/Mormon site	Assess affordable housing	Housing and Community	М	Swale Rainbow Local Housing Company with Counties and Capital a the Development Partner
3.8	Community facilities	Engagement with KCC regarding their facility. Work in partnership to explore the options for Phoenix House and its future.	Regeneration and Economic Development	S	
3.9	Creative hub/ studio space	Identify potential sites, pilot a scheme	Regeneration and Economic Development	М	Potentially within Swale House
3.10.	Community facilities	Determine Community Hub approach for The Forum car park	Regeneration and Economic Development	L	
3.11	FE college	FE college coupled with new public library as part of a Town Centre mixed use development	Regeneration and Economic Development	L	
4. HER	ITAGE				
4.1	Heritage improvement	Conservation Area appraisal to protect Sittingbourne High Street's heritage	Planning	S	Review existing Conservation Area and Conservation Management Plan.
4.2	Heritage protection	Listed building enforcement	Planning	S	Targeted action

54. Key stakeholders

54.1 Private Sector

- Landowners -They have a choice to either dispose of their assets or to potentially optimise
 receipts by entering into a partnership agreement with other landowners (including public
 sector ones) and/or developers to promote a comprehensive scheme.
- Developers will be responsible for bringing forward the actual physical development of the site and secure end users. The emerging opportunities will need to be attractive propositions (in terms of uses and profitability) to entice developers to the area.
- 54.2 Occupiers –occupiers (residential or commercial) and other businesses operating in the town centre will play an important role in developing the look, feel and offer in the town centre. As individual businesses how they present themselves, and what they offer will play a vital part in making it an attractive place to work, shop, visit and spend time. Occupiers also tend to have long-term commitments to the town and there is greater scope for collaboration to deliver improvements that contribute beyond their own immediate property or business interests, by communicating and working with other stakeholders as well as part of that community. The Council would welcome structures that further help facilitate such communication and collaboration.

54.3 Swale Borough Council - The Council has a number of roles:

- Promotional the Council will need to ensure that once the Development Framework has been adopted that it continues to promote the key sites and objectives of the plan.
- Landowner the Council has ownership in a number of the key sites and therefore is in an ideal position to bring these forward for development.
- Planning the Council will responsible for ensuring that schemes coming forward are in accordance with the Development Framework and planning policy, to protect the historic environment and to encourage better quality shop fronts and advertisements.
- Site Assembly the Council may consider taking on a facilitator role and working with landowners to assemble sites. The Council may also consider the use of its CPO powers in the event that site assembly proves to be difficult.

54.4 Network Rail

Landowner – Network Rail is a stakeholder as both a landowner and operator of the railway.

54.5 Kent County Council (KCC)

- Local Highway Authority -defining and maintaining the movement network around the town centre and ensuring it functions satisfactorily.
- Service Provider delivering some of the town's public facilities.

54.5 Central Government

There is a wide variety of funding streams supported by central government and the Council
will keep a keen eye for any opportunities. Often little time is given to submit bids therefore
it is clear that projects must be 'worked-up' in detail ready and waiting for future funds to be
made available.

55. Role of the Council

- 55.1 The Council's role has been to produce this town centre strategy SPD which sets out the approach for delivering a shared community vision.
- 55.2 The Council's interventions to deliver the vision include:
 - Use of Council assets to support economic prosperity
 - Public realm and green spaces to create places for nature and biodiversity as well as for people to socialise
 - Promote cultural, leisure and tourism initiatives in support of the retail function
 - Facilitate sustainable transport and connectivity and improve air quality and support climate change agenda
 - Improve digital technology to support business and social interaction and coworking space
 - Car parking to support retail as well as sustainable alternatives
 - Street cleansing and litter management
 - Compulsory Purchase Orders where land assembly is needed to deliver the vision.
- 55.3 The strategy set out in the SPD provides a framework for partnerships to support private sector initiatives and investment that deliver the vision, such as:
 - To encourage and facilitate investment to deliver the vision
 - To open up opportunities for external funding bids eg heritage and town centre initiatives that deliver the vision
 - Facilitate meaningful business engagement with local traders and businesses
 - Support and facilitate cultural activities and events
 - Facilitate and support community initiatives
 - Positively exploit heritage and natural assets to make more attractive and better connected
 - spaces



Agenda Item 7

<u>Policy and Resources Forward Decisions Plan – September 2022 meeting</u>

Report title, background	Date of	Open or	Lead Officer and report author
information and recommendation(s)	meeting	exempt?	
Miscellaneous constitution updates	28/9/22	Open	Head of Service: David Clifford
			Report author: David Clifford
Q1 Budget monitoring report	28/9/22	Open	Head of Service: Lisa Fillery
			Report author: Caroline Frampton
Risk Management Update	28/9/22	Open	Head of Service: Alison Blake
			Report author: Alison Blake
Sittingbourne Town Centre –	28/9/22	Open	Head of Service: Flo Churchill
Supplementary Planning Document			
			Report author: Alison Peters

This page is intentionally left blank

Policy and Resourc	es	Agenda Item:
Meeting Date	28 September 2022	
Report Title	Financial Management Re 2022/23	eport – First Quarter Monitoring
EMT Lead	Lisa Fillery, Director of Re	sources
Head of Service		
Lead Officer	Caroline Frampton, Princi	pal Accountant
Classification	Open	
Recommendations	 Members to agree to the Reserve by £100k. The Contingency Reserve. Members to approve of the Second of Resources to assess to fund expenditure at the Capital expressed Budget as described Budget as described. To note the two new of the Council should in a county wide business Director of Resources. 	delegated authority to the Director is the appropriate use of reserves year end. Denditure of £2,133,576 against the tailed in Table 2 and Appendix I. apital projects and their associated principle continue to participate in its rates pool but delegate to the in consultation with the Leader the is decision if there is a significant

1. Purpose of Report and Executive Summary

- 1.1 This report sets out the quarter 1 revenue and capital budget monitoring forecast for 2022/23. The report is based on service activity for April June 2022 and is collated from monitoring returns from budget managers.
- 1.2 The purpose of the report is to forecast the estimated outturn position for 2022/23 compared to the budget approved at Council in February 2022 and subsequently amended by virements, made under delegated authority during the year.
- 1.3 The headline figures are:
 - revenue overspend on services of £909,177 Table 1;
 - capital expenditure of £2,133,576 Table 2 and Appendix I.

2. Background

2.1 The Council operates a budget monitoring process at Head of Service level, with regular reports to the Policy and Resources Committee and the Strategic Management Team.

3. Proposals

Revenue Outturn

Table 1 - Variance by Service

	Service Manager	Working Budget	Projected Outturn 2022/23	Projected Variance
		£	£	£
Chief Executive	L. Reed	247,450	227,887	(19,563)
Policy, Governance & Customer Services	D. Clifford	2,505,840	2,480,153	(25,687)
Director of Regeneration	E. Wiggins	170,360	173,654	3,294
Director of Resources	L. Fillery	132,030	132,044	14
Housing & Community	C. Hudson	3,712,100	4,501,793	789,693
Planning	F. Churchill	835,950	968,760	132,810
Environmental & Leisure Services	M. Cassell	6,777,150	6,729,829	(47,321)
Regeneration & Economic Development	J. Johnson	(149,300)	24,553	173,853
Finance & Procurement	P. Wilson	811,740	847,365	35,625
Revenues & Benefits	Z. Kent	302,610	302,610	0
Environmental Health	T. Beattie	609,120	575,778	(33,342)
Information Technology	C. Woodward	1,377,120	1,374,523	(2,597)
Internal Audit	Head of Internal Audit	188,690	188,690	0
Human Resources	B. Sandher	483,090	462,510	(20,580)
Legal	C. Valmond	549,610	361,910	(187,700)
Corporate Items		1,795,440	1,906,118	110,678
NET REVENUE SERVICE EXPENDITURE		20,349,000	21,258,177	909,177
Financed by:				
Revenue Support Grant		(119,000)	(119,000)	0
Lower Tier Services Grant		(192,000)	(192,000)	0
Services Grant		(296,000)	(296,000)	0
Business Rates		(9,072,000)	(9,072,000)	0
New Homes Bonus		(1,407,000)	(1,407,000)	0
Collection Fund Surplus		0	0	0
Council Tax Requirement		(9,263,000)	(9,263,000)	0
TOTAL FINANCING		(20,349,000)	(20,349,000)	0
NET EXPENDITURE (Contribution (to)/ from General Fund)		0	909,177	909,177

- 3.1 The variances with brackets are underspends, i.e. income received was greater than the budget or the spend was less than budget; variances with no brackets are overspends, i.e. the income was less than the budget, or the spend was more than budget. The significant variances from budget are explained below.
- 3.2 Policy, Governance & Customer Services £25,687 projected underspend: £80,590 underspend mainly Members' Allowances, contract overspend on the Sheerness Gateway with Kent County Council of £57,000 for proposed building works.
- 3.3 Housing & Community Services £789,693 projected overspend: there is an estimated increase on temporary accommodation of £762,111.

 Based on last year comparison of the actual 1st quarter costs, homelessness accommodation costs increased 41%. Placements increased by 21%, the remaining 20% increase reflecting the growth in landlord charges. Our two main concerns with the growth in placement numbers are the difficulty in finding affordable permanent accommodation for clients and the lack of available private rented properties. The growth in landlord charges continues to be a concern, reflecting the current economic position. One landlord, who holds approximately 36% of the current accommodation occupied, has very recently advised that they will be increasing their charges by 8% in September this increase is not allowed for in the current estimates, however the Housing Service will of course be looking to mitigate this increase as best possible.
- 3.4 Planning £132,810 projected overspend: there is additional income of £231,000 to date from planning fees. In addition, a further £150,000 is anticipated from the major application at Bobbing. This is offset by consultation advice as well as a potential shortfall of income of £65,000 on local land charges due to economic uncertainly affecting the housing market and a drop in land searches fees and additional agency costs covering vacant posts.
- 3.5 Environment & Leisure £47,321 projected underspend:
 - there is a projected overspend of £212,120 on refuse collection including £229,900 indexation compensation payable to contractor;
 - projected overspend of £38,980 re Street Cleansing being higher indexation of costs than anticipated;
 - projected underspend of £40,140 re Public Conveniences, new facilities not yet in service;
 - projected overspend of £33,090 re Parks & Open Spaces;
 - projected overspend of £60,000 re Grounds Maintenance contract;
 - projected additional income of £369,710 re Parking Management, including £68,080 MSCP increased usage from leisure complex and pandemic recovery, £258,870 additional parking fees, £79,380 additional excess parking fees, £25,570 rent for masts, additional service payments due to parking companies £39,980 and external contractors costs £10,480;
 - projected net £18,340 other additional costs from miscellaneous other services.

- 3.6 Regeneration and Economic Development projected overspend £173,853: mainly agency staff, rent review legal costs and energy bills at Swale House. Additional Facilities Management costs and reduced rental income at Bourne Place.
- 3.7 Finance & Procurement projected overspend £35,625: additional consultancy advice and recruitments costs.
- 3.8 Revenues & Benefits £nil projected variance: forecast underspends within Revenue & Benefits are to be transferred to reserves to fund the transformation work to support the move to the banded CTS scheme.
- 3.9 Shared Services £244,219 projected underspend: the Legal Services projected underspend of £187,700 is due to additional income from recharges to Maidstone and Tunbridge Wells. There is a projected underspend on the service recharge from Maidstone Council for HR of £20,580.
- 3.10 Corporate Items projected overspend of £110,678: this is mainly additional insurance costs £66,000 as a result of higher property premiums directly related to increased building costs and reduced external interest income.

Reserves

3.11 Members to agree to top up the Pensions & Redundancy Reserve by £100,000. This is to be met from the Budget Contingency Reserve.

Capital Expenditure

- 3.12 This section of the report details actual capital expenditure to end of quarter 1 and highlights any variations between the revised 2022/23 capital budget and the projected outturn. The revised budget includes the 2021/22 roll forwards as agreed by the Policy and Resources Committee 13 July 2022.
- 3.13 Members to note that two new capital schemes have been approved
 - Lynsted Churchyard Walls Capital Receipts £120,000
 - Coach Parking Sheerness Reserves £35,000
 - and budgeted spend on Oare Gunpowder Works is increased to £29,890.
- 3.14 Actual expenditure is £2,133,576 which is 6% of the budget. A summary is set out in Table 2 below and further details are shown in Appendix I.

Table 2 – Capital Expenditure to end of June 2022

Capital Scheme	2022/23 Revised Budget	2022/23 Actual to end of June 2023	Projected Variance
	£'000	£'000	£'000
Total Housing & Community Services	29,025	505	0

Capital Scheme	2022/23 Revised Budget	2022/23 Actual to end of June 2023	Projected Variance
	£'000	£'000	£'000
Total Regeneration & Economic Development	4,620	1,539	0
Total Environment & Leisure	2,016	73	4
Total ICT	219	17	0
Total Policy	50	0	0
Total Capital Programme	35,930	2,134	4

- 3.15 Housing and Community Services Disabled Facilities Grant funding is from Central Government and is paid via Kent County Council. The grant is part of the overall Better Care Fund which incorporates aspects of health, and the Disabled Facilities Grant (DFG) money which must be used on mandatory grants that the Council administers. The money should be rolled over to the following year to continue funding grants approved within the year. The spend is dependent on applications received, and due to Covid-19, owners not wanting work to proceed or builders unable to carry out work, the number and spend on grants has been impacted. Additionally, once a grant is approved the applicant has 12 months to complete the work, therefore the DFG spend is a constant rolling process that crosses financial periods.
- 3.16 There has been a delay to the planned expenditure to deliver affordable homes within the district, however the current assumptions are that this spend will now fall in future years and so there is no variance on the project at this stage.

Funding of the 2022/23 Capital Programme

3.17 The 2022/23 capital programme expenditure of £35,929,630 is to be funded as set out in Table 3 below.

Table 3: Capital Programme Funding

	2022/23 Revised Budget
	£'000
Capital grants and other contributions	6,404
Capital receipts	1,528
Earmarked reserves	2,108

	2022/23 Revised Budget
Borrowing	25,890
Total Capital Funding	35,930

4. Kent Business Rates Pooling agreement

- 4.1 Local authorities are able to enter into arrangements with other Councils to pool their business rates. Legislation allows councils to voluntarily enter into a business rates retention pool. Councils within a pool are treated as a single entity with tariffs and top ups netted off and a single levy rate applied. In two tier areas this creates the potential for the levy paid by Borough Councils being reduced thus retaining more resources in the local area. Swale has been member of the Kent Business Rates Pool since 2015/16.
- 4.2 On 16 September the Kent Finance Officers met and discussed the future of the Kent Business rates Pool. Swale has been part of these arrangements for a number of years now. The main conclusions were;
 - There are still potentially significant financial benefits to a pool, and
 - In looking at the optimal composition there may be some opportunity to change the membership.
- 4.3 Currently Canterbury, Tunbridge and Malling, Sevenoaks and Dover are not in the pool but receive some compensatory payments from total pool receipts. The Council which has by far the biggest growth in business rates above base line is Swale and Swale will be the biggest beneficiary of any pool. The pool has to reapply to DLHUC by 7 October therefore this item is being considered at this meeting. There would still be an option for the pool not to proceed up to 28 days after the Local Government Finance Settlement is received.
- 4.4 Discussions are underway currently with KCC and the other boroughs but we do not yet have the full information to make a final decision. Given the timing of the response required by DLHUC it is recommended that the Council should in principle participate in a county wide business rates pool but delegate to the Chief Financial Officer in consultation with the Leader the authority to change this decision if there is a significant change in circumstances.

5. Alternative Options

5.1 None identified – this report is largely for information.

6. Consultation Undertaken or Proposed

6.1 Heads of Service and Strategic Management Team have been consulted in preparing this report.

7. Implications

Issue	Implications
Corporate Plan	Good financial management is key to supporting the Corporate Plan objectives.
Financial, Resource and Property	As detailed in the report. Budget holders will need to review the current forecast position to identify savings to address the forecast overspend.
Legal, Statutory and Procurement	The monitoring report is not a statutory requirement, but it is a requirement of the Council's Financial Regulations.
Crime and Disorder	None identified at this stage.
Environment and Climate/ Ecological Emergency	The report identifies a wide range of expenditure headings which support the Council's Climate and Emergency Action Plan.
Health & Wellbeing	None identified at this stage.
Safeguarding of Children, Young People and Vulnerable Adults	None identified at this stage.
Risk Management and Health and Safety	The Council's overall financial position is a key risk in the Council's Corporate Risk Register.
Equality and Diversity	None identified at this stage.
Privacy and Data Protection	None identified at this stage.

8. Appendices

- 8.1 The following documents are published with this report and form part of the report:
 - Appendix I: Capital Expenditure to end of June 2022/23

9. Background Papers

• Council Meeting Agenda and Minutes 23 February 2022 Item 12

Capital Quarter 1 2022/23

	2022/23 Working Budget	2022/23 Actual to date	2022/23 Projected Variance	Funding Notes
	£	£	£	
Housing & Community Services				
CCTV	60,000	0	0	Reserves
Disabled Facilities Grant Discretionary	3,792,330	0	0	External Grant
Disabled Facilities Grant Mandatory	1,927,530	462,685	0	External Grant
Housing Repair Grants Over 60	0	1,000	0	External Grant
RHB2 Decent Home Loans Owner Occupier	0	6,660	0	Long Term Loans/ Grants
Winter Warmth Grants	0	13,479	0	External Grant
Local Housing Company	23,000,000	21,464	0	Borrowing
Local Housing Company - Business Planning Work	192,760	0	0	Housing & Commercial Growth Business Fund
Land Regeneration/Improvement Works at Dolphin Barge Museum & Skatepark	52,060	0	0	Special Project Fund
Total Housing & Community Services	29,024,680	505,288	0	
Regeneration & Economic Development				
Sittingbourne Town Centre	641,080	0	0	Borrowing
Faversham Creek Basin Regeneration Project (Swing Bridge)	200,000	0	0	Capital Receipts
High Streets	424,000	0	0	Town Centres, High Street Fund
Queenborough & Rushenden Klondyke Land Improvement	0	652,943	0	External Grant
Coronation Clock Tower Sheerness	81,600	79,360	0	Improvement & Resilience Fund/ Town Centres, High Street Fund/ S106
Redevelopment of Master's House, Sheerness	1,318,670	530,920	0	Improvement & Resilience Fund/ Capital Receipts/ External Grant
Swale House Refurbishment	1,954,630	276,065	0	Borrowing
Total Regeneration & Economic Development	4,619,980	1,539,288	0	

³age 119

Capital Quarter 1 2022/23

	2022/23 Working Budget	2022/23 Actual to date	2022/23 Projected Variance	Funding Notes
	£	£	£	
Environment & Leisure				
Barton's Point Coastal Park - replacement bridge	7,810	3,959	0	Capital Receipts
Beach Huts	60,000	0	0	Capital Receipts
Coach Parking Sheerness	35,000	0	0	Reserves
Gunpowder Works Oare Faversham - new footbridge and connecting paths	29,890	0	0	S106
Sheppey Improvement Fund	190,000	0	0	Capital Receipts
Leisure Centres / Changing Places toilets	293,850	0	0	Borrowing/ Grant
Lynsted Churchyard Walls	120,000	0	0	Capital Receipts
Milton Creek Access Road	40,000	0	0	Reserves
New Play Area – Iwade Schemes	45,000	0	0	S106
Open Spaces Play Equipment	456,000	0	0	S106
Play Improvements	200,000	64,984	0	Capital Receipts £50k/ Special Projects Fund/ Reserves
Public Toilets (including Minster Leas, Queenborough All Tide Landing, Forum Sittingbourne, Milton Creek Country Park and Toilets & Shower Block Barton's Point)	257,620	0	0	Special Projects & Improvement / Resilience Fund
Resurfacing Promenade, The Leas	73,830	0	0	External Grant
Resurfacing Shellness Road, Leysdown	0	3,677	3,677	Leysdown Project Reserve
Wheeled Bins	207,450	0	0	R & R Reserve
Total Environment & Leisure	2,016,450	72,620	3,677	

Capital Quarter 1 2022/23

	2022/23 Working Budget	2022/23 Actual to date	2022/23 Projected Variance	Funding Notes
	£	£	£	
ICT				
ICT Infrastructure & Equipment Replacement	218,520	16380	0	R & R Reserve
Total ICT	218,520	16,380	0	
Policy				
Council Chamber IT Equipment	50,000	0	0	Capital Receipts
Total Policy	50,000	0	0	
Total Capital Programme	35,929,630	2,133,576	3,677	

Policy & Resources Committee Meeting				
Meeting Date	28 th September 2022			
Report Title	Risk Management Update			
EMT Lead	Lisa Fillery – Director of Resources			
Head of Service	Alison Blake – Interim Head of Audit			
Lead Officer	Alison Blake – Interim Head of Audit			
Classification	Open			
Recommendations	To consider the Council's corporate risks, gaining assurance that key risks are being appropriately managed.			

1 Purpose of Report and Executive Summary

- 1.1 Reporting of risk information is key to ensuring risks are being appropriately identified and managed and, ultimately, to ensuring the Council achieves its priorities. This report sets out the Council's corporate risks which have been reviewed and updated in light of the new Risk Management Framework, progress on implementing planned controls and other changes surrounding the risk.
- 1.2 The purpose of the report is to provide Members of Policy & Resources Committee with an overview of risks which could prevent achievement of the Council's strategic priorities, and how these risks are being managed.
- 1.3 Some key changes have been made to the corporate risks including the addition of two new risks around recruitment and retention of staff, and the implications from the cost-of-living crisis. Additionally, while it is difficult to compare old and new risk scores the homelessness risk has increased. Appendix I outlines further details on the corporate risks and how they have changed.

2 Background

- 2.1 The Council's risk management arrangements have been in place since 2015, with Mid Kent Audit facilitating the operation of the overall process. The Risk Management Framework has recently been comprehensively reviewed and updated, with the final version approved by Audit Committee in July 2022. Over the years risk management processes have become well established with officers engaged in the process and aware of their risks and how to manage them.
- 2.2 Risk information is routinely reported to Senior Management Team (SMT) and Members. SMT receive quarterly updates on all corporate and key operational risks. Before the new committee structure Informal Cabinet received 6-monthly reports on the Council's key risks, and this is now the responsibility of Policy &

- Resources Committee. Audit Committee receive an annual report on the effectiveness of the Council's risk management arrangements.
- 2.3 Historically corporate and operational risks have been captured on spreadsheets and a central version maintained by Mid Kent Audit. To further embed risk management arrangements risk management software (JCAD) has been purchased and configured to reflect the Council's Risk Management Framework. JCAD will ensure risk owners have direct access to their risks, including reviewing and updating these risks routinely. It will also improve the reporting of risk information across the Council.
- 2.4 Operational risks across all Council services (including shared services) are currently being reviewed and updated alongside the JCAD roll out to ensure they are current and reflect the new Risk Management Framework. Once complete key risk information will be reported to Senior Management Team and Members.

3 Proposals

3.1 Members of Policy & Resources Committee are responsible for oversight and challenge of how the Council's key risks are managed. In particular the management of those risks above the Council's risk appetite. As such Members are asked to consider the Council's risks and whether they are being appropriately managed.

4 Alternative Options

4.1 Identifying and monitoring the Council's risks is a key component of effective governance. The Council could decide not to identify, monitor and report on high-level risks, but this would be contrary to the agreed Risk Management Framework and principles of good governance.

5 Consultation Undertaken or Proposed

5.1 All risk owners and Heads of Service have been involved in the identification and assessment of the Council's risks. The risks reported here have been reviewed and updated by the relevant risk owner.

6 Implications

Issue	Implications
Corporate Plan	Effective risk management is part of the Council's governance framework. The purpose of the risk management process is to ensure that key risks are identified and appropriately managed as the Council pursues its Corporate objectives.

Financial, Resource and Property	Investment in developing risk management arrangements is being met from existing resources within the Mid Kent Audit partnership. No implications identified at this stage.
Legal, Statutory and Procurement	None identified at this stage
Crime and Disorder	None identified at this stage
Environment and Climate/Ecological Emergency	None identified at this stage
Health and Wellbeing	None identified at this stage
Safeguarding of Children, Young People and Vulnerable Adults	None identified at this stage
Risk Management and Health and Safety	This report is about risk management. No H&S implications identified at this stage.
Equality and Diversity	None identified at this stage
Privacy and Data Protection	None identified at this stage

7 Appendices

- 7.1 The following documents are to be published with this report and form part of the report:
 - Appendix I: Risk Management Update

8 Background Papers

 Risk Management Framework 2022: Appendix I Swale Risk Management Framework - 2022 Draft.pdf



Risk Management Update

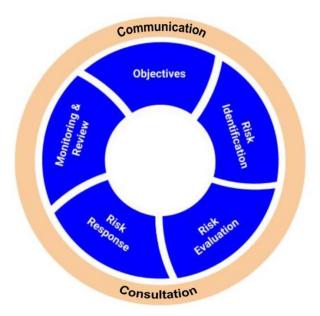
September 2022



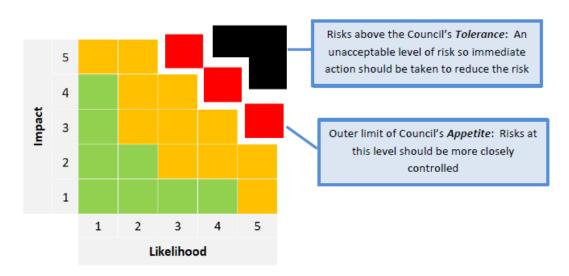
Risk Management Process

A risk is a **potential future event that, if it materialises, effects the achievement of objectives.** Risk management is the process of identifying, measuring and responding to risks. These processes help to ensure that the Council achieves its corporate and service objectives by controlling risks in balance with resources. Good risk management also increases our ability to cope with developing and uncertain events and helps to instil a culture of continuous improvement and optimisation.

The Risk Management Framework sets out the Council's approach to managing corporate and operational (service) risks. The risk management process is broken down into the following key components, which start with being clear about what the Council, or service are trying to achieve.



The Risk Management Framework also includes the Council's risk appetite statement, which articulates how much risk the Council is comfortable with and able to bear. The Council recognises that to achieve its objectives it must take risks, but that some risks are unacceptable (above our tolerance) and so action should be taken immediately to manage these risks. Risk appetite and tolerance are illustrated in the following matrix:



Corporate Risks

The Council's corporate risk register includes risks that could hinder the Council in achieving its strategic priorities and delivering the overall function of the Council. These risks are owned by Members and Senior Management Team (SMT) who are responsible for managing risks by ensuring action is taken to reduce the risk where possible.

Risk owners in SMT have reviewed and updated their corporate risks. This review has been conducted using the new Risk Management Framework, which means the risks have been re-scored using the new impact and likelihood scoring criteria, as set out in Appendix Ia. The new Framework also re-defines the Council's risk appetite and so the colour rating of the risks has been updated.

The risk matrices below detail the risk scores of the corporate risks. They show how the risks scored under the old Framework (as at April 2022) and how the risks score in the new Framework (as at September 2022) – both in terms of the *current rating* and the *mitigated rating* (i.e. what the risk score will be once planned actions have been completed). Further detail on the corporate risks, including a description of the risk and details of existing and planned key controls are outlined below the diagram.

OLD Risk Management Framework Current Risk (Corporate) - April 2022 5 4 АНХ Likelihood ΕF CD 3 G K 2 1 2 1 3 4 5 **Impact**



Current Risk (Corporate) - September 2022 5 B 4 I A 3 O JK EF GH CD N N

3

Impact

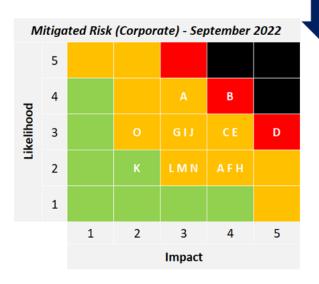
4

1

2

5

NEW Risk Management Framework



Summary of Key Changes

Worsening economic conditions mean ongoing financial implications associated with the *homelessness* risk. This has resulted in an increase in the impact of this risk.

The risk *social inclusion* has been removed and replaced with the *demands and community pressure* risk. The new risk reflects the implications to the Council of the cost-of living crisis resulting from increased demand to support residents and business in the Borough and from potential loss of income.

The *recruitment and retention* risk has been added to the corporate risk register as services across the Council struggle to retain staff and recruit to vacant posts. The ongoing economic conditions mean there is the potential for this position to worsen having Council-wide implications, rather than affecting only some services.

The risk description for *design of major contracts* has been updated to reflect adverse market conditions which are affecting contractor costs.

The likelihood of both *housing supply* and *major contractor failure* have decreased. Housing supply due to nearing delivery of the 5-year housing supply and contractor failure due to the successful implementation of controls to support contractors who may be struggling.

Corporate Risk Register

Risk (title / full description)	Risk Owner	Key Existing Controls		Current rating		Controls planned	Mitigated rating		
kisk (title / fail description)			Impact	L'hood	Grade	Controls planned	Impact	L'hood	Grade
Homelessness Increases in homelessness from the lifting of the eviction ban and other social economic impacts from the pandemic create additional workload and increased cost burden for the Council.	Ben Martin & Charlotte Hudson	- Review of temporary accommodation provision and maximising use of public sector assets through joint working with social housing partners and considering other opportunities (e.g. use of void accommodation) - Supporting / influencing developers to unlock additional social housing - Landlord incentive scheme and close working with landlords and housing providers to incentivise private sector housing options and negotiate temporary accommodation costs - Housing Allocations Policy - Homeless Prevention Team in place - Forecasting of homelessness spend and adjustments to budgets made as part of mediumterm financial planning. - Temporary Accommodation Improvement Plan in place and being actioned.	5	4	20	 Undertake a tender process for provision of temporary accommodation Increasing supply of affordable housing to increase rental supply Review all those in temporary accommodation households to ensure accommodation is being used, benefit claims are maximised and appropriate support given Revised Housing Strategy being drafted for October Housing and Health Committee. Additional temporary Housing Benefit Officer being employed to ensure maximum housing benefit is claimed on TA. Business case being prepared for Council purchase of properties to use as temporary accommodation 	3	4	12
Worsening inflation and the cost-of-living crisis increase pressures on individuals and business. This results in an increase in demands on Council services, loss of income and community pressure, leading to increased costs and reputational damage.	Richard Palmer & Charlotte Hudson	- Internal Cost of living working group - Administration of Household Support Fund - Volunteer sector group in place to identify key risks and collaborative working - Controls outlined in the Homelessness risk	4	5	20	- Government Programme of support likely to be announced. - Explore Redirection of grant funds to support increase on demand to VCS - Use of Policy & Practice data platform to provide targeted support	4	4	16

Risk (title / full description)	Risk Owner	Key Existing Controls		Current rating		Controls planned	Mitigated rating			
kisk (title / fail description)			Impact	L'hood	Grade	Controls planned	Impact	L'hood	Grade	
and core Council services to	Mike Baldock & Lisa Fillery	- Budget setting & monitoring process and Medium-Term Financial Plan - Awareness of proposed changes to local government finance - Information sharing at Chief Finance Officers and Chief Accountants Groups - Use of specialist local government financial consultants - Reserves strategy - Income generation initiatives - Ongoing regular reporting to SMT and the Leader, including a Finance Sub Group to consider the budget and fees & charges		3	15	 All services to review budgets with a view to achieving the required savings (of £2.875m) to deliver a balanced budget for 23-24 Aligning the fees & charges and budget setting process Future Council decision making to ensure resources match spending plans 	4	3	12	
Design of Major Contracts Changes in political direction Central and local) or service Decification result in significant changes in how major contracts are delivered when the contract expires (e.g. grounds maintenance and waste). This along with the impact of the economic crisis and adverse market forces has significant financial consequences for the Council.	Mike Baldock, Julian Saunders & Martyn Cassell	the budget and fees & charges - Robust tender process that includes the early identification of contracts approaching the end of their term - Consultant engaged for grounds maintenance and waste contracts to provide guidance on financial implications and meeting industry standards - Ongoing engagement with Members to provide a clear perspective on direction - Awareness of central government legislative changes - Review potential methods of operation, including researching approaches adopted by other local authorities - Early market testing to support financial predictions - Design of waste specification completed with careful consideration of financial implications and good use of competitive dialogue process to inform		3	15	- Continued Member engagement especially since change of governance structures, discussion at environment committee and Member briefing ahead of final contract award committee - Continue to follow Government consultations on new legislation — some basic updates received but no confirmation on when full details will be released - Final waste and street cleansing tender stage underway followed by evaluation - Continue to research alternatives to commissioned services and ways to reduce financial implications	5	3	15	

Risk (title / full description)	itle / full description) Risk Owner Key Existing Controls		Cu	Current rating		Controls planned	Mitigated rating		
Misk (title / Tall description)	Misk Owner	Rey Existing Controls	Impact	L'hood	Grade	Controls planned	Impact	L'hood	Grade
Cyber Security Incident Security breach or system weakness leads to cyber-attack that results in system unavailability and financial or legal liability.	Mike Baldock & Julie May	- Effective backup arrangements - External testing - ICT policies & staff training, including disaster recovery plan - Cyber security testing & training, plus awareness quarterly campaigns - Nessus scanning software reporting daily on system vulnerabilities - Darktrace enterprise cyber immune system deployed - New firewall in place (August 2022)	4	3	12		4	3	12
Affordable Housing Limitations in funding and harket interest result in failure develop a good quality, viable project for the delivery of affordable housing.	Ben Martin & Charlotte Hudson	1) Access to expert consultancy and legal advice 2) Strong relationships with RPs that develop in Swale 3) Capital funding agreed by Council 4) SBC Landholdings identified to support the project 5) Review of best practice 6) Initial scoping and viability work undertaken on landholdings 7) Available sources of funding reviewed 8) Testing the market for possible partners 9) Local Housing Company set up and director appointed to lead on development of sites		3	12	1) Deliver 3 development sites agreed by Cabinet 2) Monitor market for land acquisitions 3) Acquire suitable land to enable development of Affordable Housing 4) Homes England grant application being developed 5) Become an investment partner with Homes England 6) Rainbow Homes to become a registered provider	4	2	8
Borough wide Infrastructure Infrastructure programmes don't align to the local plan review and the Infrastructure Delivery Plan and fail to make a robust case for public funding and / or to support development proposals that create sustainable communities.	Mike Baldock, Flo Churchill & Joanne Johnson	Regular communication with developers, KCC, Kent CCG and infrastructure agencies (i.e. highways) government Independent specialist advice / support to work on viability / realistic development modelling Pursue funding opportunities/lobby agencies and Government/support delivery agencies to progress schemes Head of Regeneration & Economic Development actively seeking public funding UK Shared Prosperity fund investment plan to unlock central government allocation Submission of Levelling-Up Fund business case		3	12	- Continue to strengthen relationships and communications with developers - Exploring development strategy options in the review Local Plan to support local bids and funding - Junction 5 proposals underway and due to be completed by 2024 - Pursue private sector funding streams - Key Street and Grovehurst junctions also agreed and start in 2022 - Pursuing commitment for major improvement to M2J7 with KCC and Canterbury CC - Discussions with Sittingbourne CCG to establish an investment plan for the area	3	3	9

Risk (title / full description)	description) Risk Owner Key Existing Controls		Cu	rrent ratii	ng	Controls planned	Mitigated rating			
nisk (title / Tull description)	NISK OWITEI			L'hood	Grade	Controls planned	Impact	L'hood	Grade	
Housing Supply Council continues not to deliver the 5year housing supply leading to increased ad hoc greenfield planning applications and potential appeals costs.	Mike Baldock & Flo Churchill	- Provision of a sound evidence base to support the Council's proposals for housing delivery - Review progress against the Local Plan requirements and implement actions through housing delivery action plan		3	12	- Local Plan review being progressed - Promote sites with early delivery programmes - 2021 Housing Delivery Action Plan agreed and being implemented - Ensure Members are kept up to date with key regulation and legislation changes	4	2	8	
As a result of the current recruitment market the Council truggles to recruit and retain the right staff resulting in increased costs and a loss of productivity.	Mike Baldock, Lisa Fillery & Georgia Hawkes	Workforce strategy monitoring & reporting Training & development programme (including hybrid working skills and SmartPath to support managers) Occupational health, employee support and HSE Stress Survey Recruitment process that includes ability to adjust pay and market supplement for hard to recruit jobs Rewards package reviewed regularly Commissioning specialist external support as required Online onboarding of new staff Use of ClearReview to encourage continuous conversations and clear objectives Hybrid Policy and service review of hybrid		4	12	- Explore further creation of career grades and the ability to bring in graduates - Strengthen the succession planning process - Explore an increase in HR resources to support alternative recruitment methods	3	3	9	
Climate & Ecology Emergency The Council is unable to deliver the climate & ecological emergency motion agreed at Council in June 2019.	Julian Saunders & Martyn Cassell	working arrangements - Climate & ecology emergency Member / officer steering group established - Annual report to Council to monitor progress - Corporate Action Plan being delivered - Annual revision of action plan including focus on top 10 actions	3	3	9	 Swale House refurbishment will be completed Environmental gains factored into major contracts (e.g. GM, and Waste and Street Cleansing) Key environmental policies remain in draft (new local plan) 	3	3	9	

Risk (title / full description)	Risk Owner	Key Existing Controls		Current rating		Controls planned		Mitigated rating		
Nisk (title / Tull description)			Impact	L'hood	Grade	Controls planned		L'hood	Grade	
Swale House Refurbishment As a result of cost uncertainties in the construction market the refurbishment of Swale House does not support 'new ways of working'.	Monique Bonney & Emma Wiggins, Joanne Johnson	- New ways of working (NWOW) steering group in place to support physical and cultural changes - Participation in Climate & Ecological Emergency group - Consultant (Quartz) in place to provide advice to project team - Cabinet agreement to award the contract March 2022. Work to start from late spring - Contract in place to govern the works		3	٥	- Regular contractor meetings to monitor delivery	2	2	4	
Cocus on established priorities Comerging issues and short-term Conitiatives dissipate resources	Mike Baldock & Larissa Reed	- Agreed corporate plan priorities which have been prioritised and are being monitored through Pentana - Service planning process for 2022/23 designed to relate activity more explicitly to resources and priorities - Regular one-to-one meetings between cabinet members, deputies and heads of service and regular Cabinet meetings on progress of priorities - Robust budget-setting process - Single CLT member identified to monitor/coordinate cross-cutting work on each corporate-plan objective - Directors have overall responsibility for the delivery of the priorities - Annual report process to be focused on corporate-plan objectives - Business cases prepared to link projects to priorities & corporate plan	3	3	9	- An LGA Peer Review happened in September 2021 on Recovery – progress against delivery of actions is monitored every 6 weeks	3	2	6	

Pick (+i+lo / full description)	sk (title / full description) Risk Owner Key Existin		Current rating existing Controls			Controls planned	Mitigated rating		
Kisk (title / Tail description)	Kisk Owner			L'hood	Grade	Controls planned	Impact	L'hood	Grade
Funding Capital Spend Delivery of coalition priorities requires capital spend which cannot be accommodated within the revenue budget. Including pressures from delivery of Swale House Refurbishment and lending to Rainbow Homes.	Mike Baldock & Lisa Fillery	- Revenue implications of capital explicitly funded through revenue budget - Liaison with commercial tenants - All capital projects to have business case agreed by Committee		3	9	- Capital schemes may generate new revenue income streams - Generation of capital receipts through selling assets - North Kent Pooled Business rate fund to meet capital costs - Work more closely with commercial tenants - Consultant working on the Rainbow Homes business case and reviewing costs	3	2	6
Major Contractor Failure or Decline Ontractor financial difficulties on in general or impacts from Conomic/market factors result in existing suppliers not delivering as per the contract. This results in the Council not getting the anticipated level of service or at its worst a complete failure in the service / company insolvent.	Mike Baldock, Julian Saunders & Martyn Cassell	- Robust tender process - Contracts in place and regularly monitored - Annual reconciliation of invoices paid to contractors - Regular dialogue with contractors and use of performance mechanisms - Awareness of industry developments and best practice - Routine financial checks - Discussions with contractors around the impact of COVID-19 / other external issues - Supporting contractors to undertake new initiatives to resolve problems		2	6		3	2	6
As a result of the introduction of the committee structure members / officers initially struggle to adapt to new governance arrangements, leading to potential reduction in performance.	Mike Baldock & David Clifford	- Member briefings - Officer training on informal mechanisms for decision making and presenting to committees - Training for current Cabinet Members - Legally compliant Constitution - Member constitution working group continues to meet regularly - Robust mechanisms including pre-committee meetings and forward decision plans for sighting decision-makers on reports		3	6	- Ongoing ability to tweak the Constitution as it beds in	2	3	6

APPENDIX Ia Definitions for Impact and Likelihood

The overall risk score is comprised of impact and likelihood. So that we achieve a more consistent understanding when assessing risks, the following definitions are used to inform the assessment of risks.

RISK IMPACT

Level	Service	Reputation	Wellbeing	Legal/Compliance	Financial	Strategic Objectives
Catastrophic (5)	Ongoing failure to provide an adequate service in a key area	Perceived as a failing authority requiring intervention	Significant staff dissatisfaction, long term absence, or increased staff turnover including key personnel	Litigation almost certain and difficult to defend. Breaches of law punishable by imprisonment. Possible responsibility for death.	Uncontrollable financial loss or overspend over £1.5m	Failure to deliver multiple key priorities
Major (4)	Key service areas disrupted 5+ days Other service areas ongoing failure	Significant adverse national publicity	Adverse staff dissatisfaction, or increased absence and turnover of staff	Litigation expected and uncertain if defensible. Breaches of law punishable by significant fines. Fails to prevent death, causes extensive permanent injuries or long-term sick	Financial loss or overspend greater than £1m	Failure to deliver key priority
Moderate (3)	Key service disruption 3-5 days Other service disruption 7+ days	Adverse national publicity of significant adverse local publicity	Declining staff satisfaction, or some loss of staff due to absence or turnover	Litigation expected but defensible. Breaches of law punishable by fines. Fails to prevent extensive permanent injuries or long- term sick.	Financial loss or overspend greater than £700k	Unsatisfactory delivery of priorities
Minor (2)	Key service disruption 2 days Other service disruption 2-7 days	Minor adverse local publicity	Short-term dissatisfaction, minor loss of staff due to absence or turnover	Complaint or litigation possible. Breaches of regulations or standards. Long term injuries or sickness.	Financial loss or overspend greater than £100k	Poor delivery of priorities
Minimal (1)	Any service disruption 1+ day	Unlikely to cause adverse publicity	Loss of staff morale but unlikely to result in absence or turnover of staff	Unlikely to cause complaint. Breaches of local procedures.	Financial loss or overspend under £100k	Minimal reduction in delivery of priorities

RISK LIKELIHOOD

Level	Probability	Description
Highly Probable (5)	80% +	Without action is likely to occur; frequent similar occurrences in local government / Council history or anticipated within the next 6 months.
Probable (4)	60% - 80%	Similar occurrences known often in local government / Council history or anticipated within the next 12 months.
Possible (3)	40% - 60%	Similar occurrences experienced in local government / Council history or anticipated within the next 18 months.
Unlikely (2)	20% - 40%	Not unheard-of occurrence in local government / Council history. Anticipated within the next 2 years.
Rare (1)	0% - 20%	Seldom occurs; no recent similar instances in local government / Council history.

